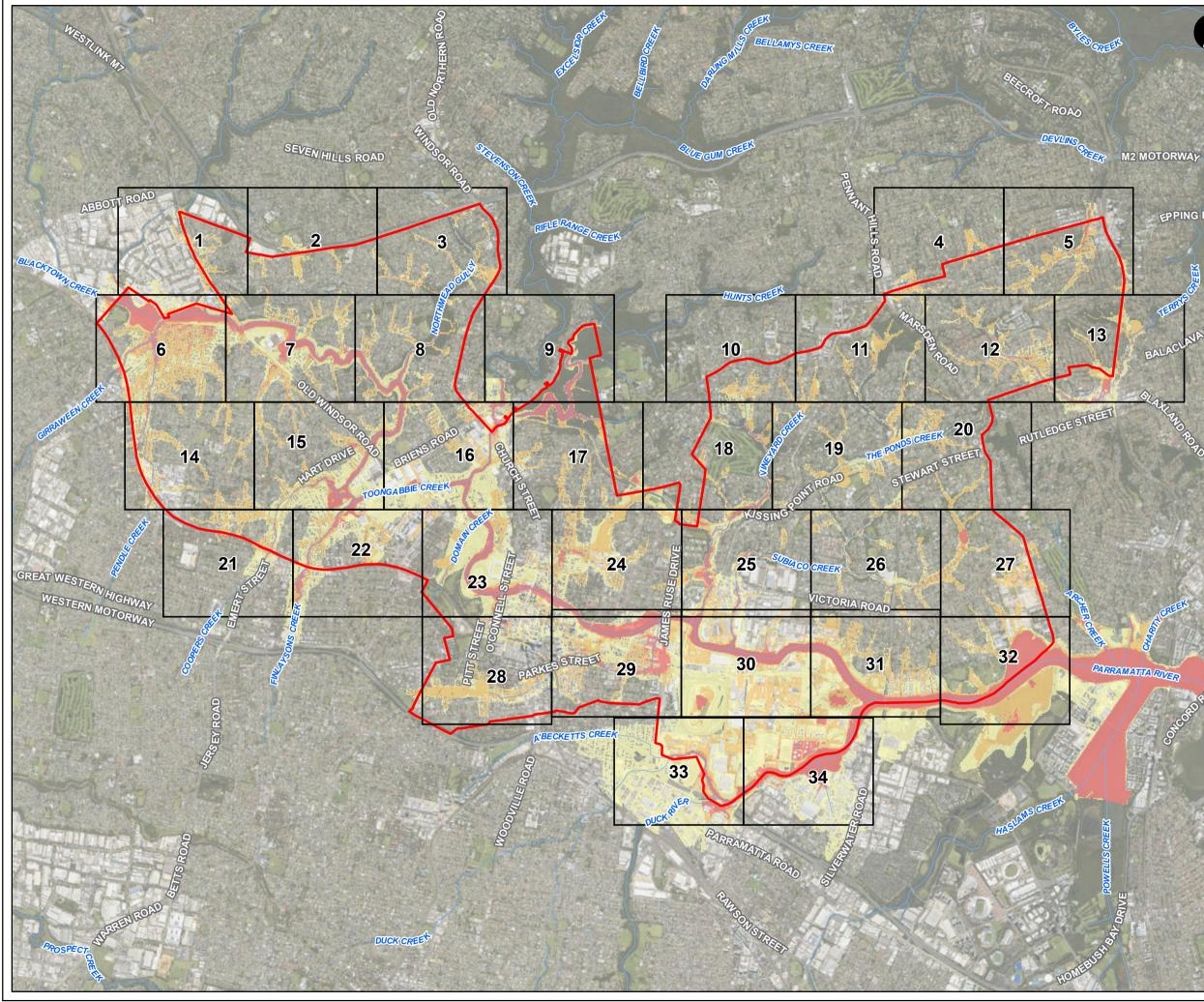
# APPENDIX

### FLOOD RISK PRECINCT MAPS





responsibility for verifying the accuracy and completeness of the data

**DRAFT - FOR PUBLIC EXHIBITION** 

### Risk Precinct Maps Overview and Figure Index Sheet

Parramatta River Flood Study

Project Code: 59916074 Drawn By: AS, Checked By: MM Map: 59916074-GS-030-OverviewFRP.mxd Rev: 06 Date: 2023-05-29

### Legend

EPPING ROAD

BALA



Watercourse



### Flood Risk Precincts

Low

Medium

High


### Figure J1.1

### 1. Coordinate System: GDA 1994 MGA Zone 56

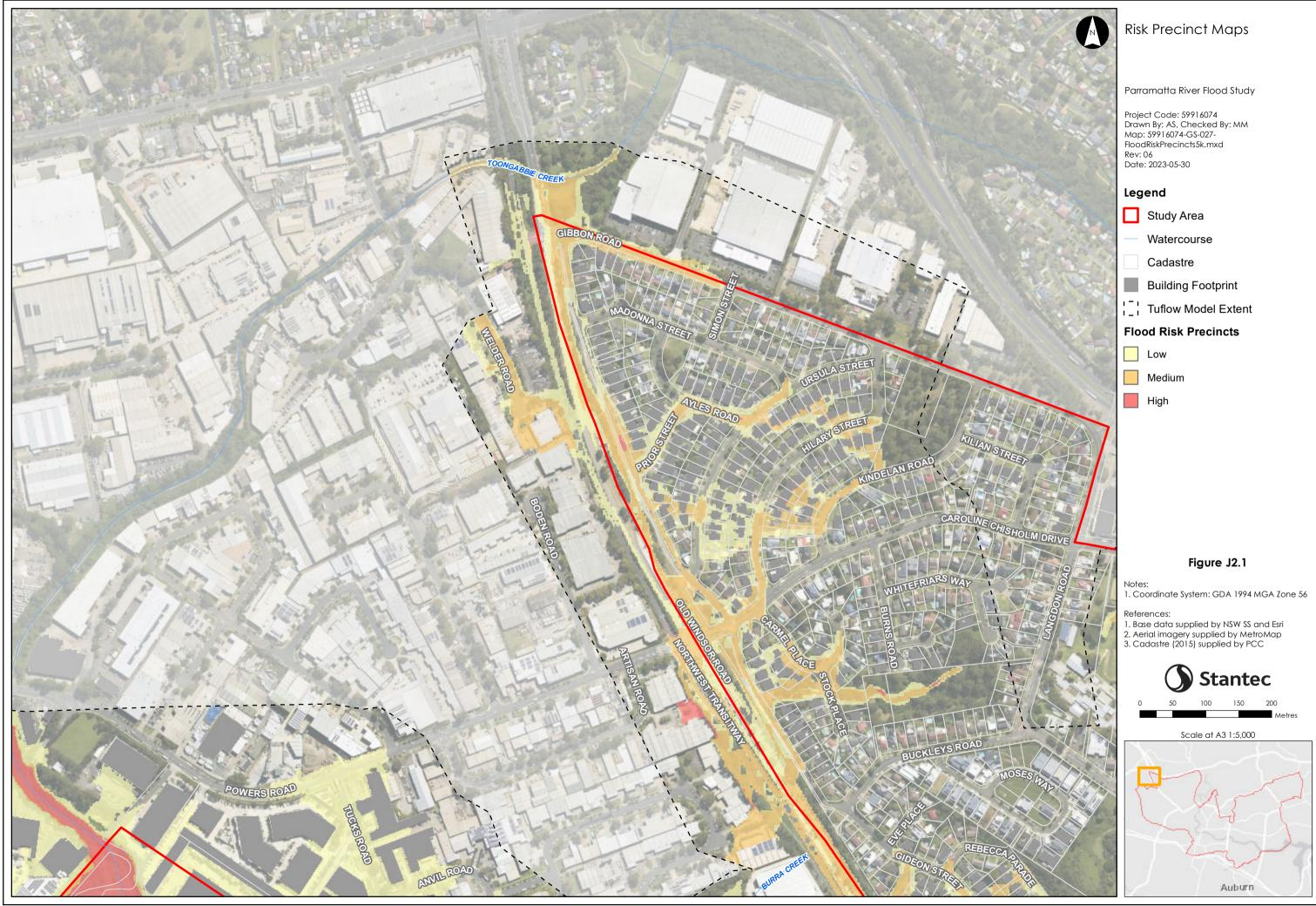
Notes:

References:

1. Base data supplied by NSW SS and Esri 2. Aerial imagery supplied by MetroMap





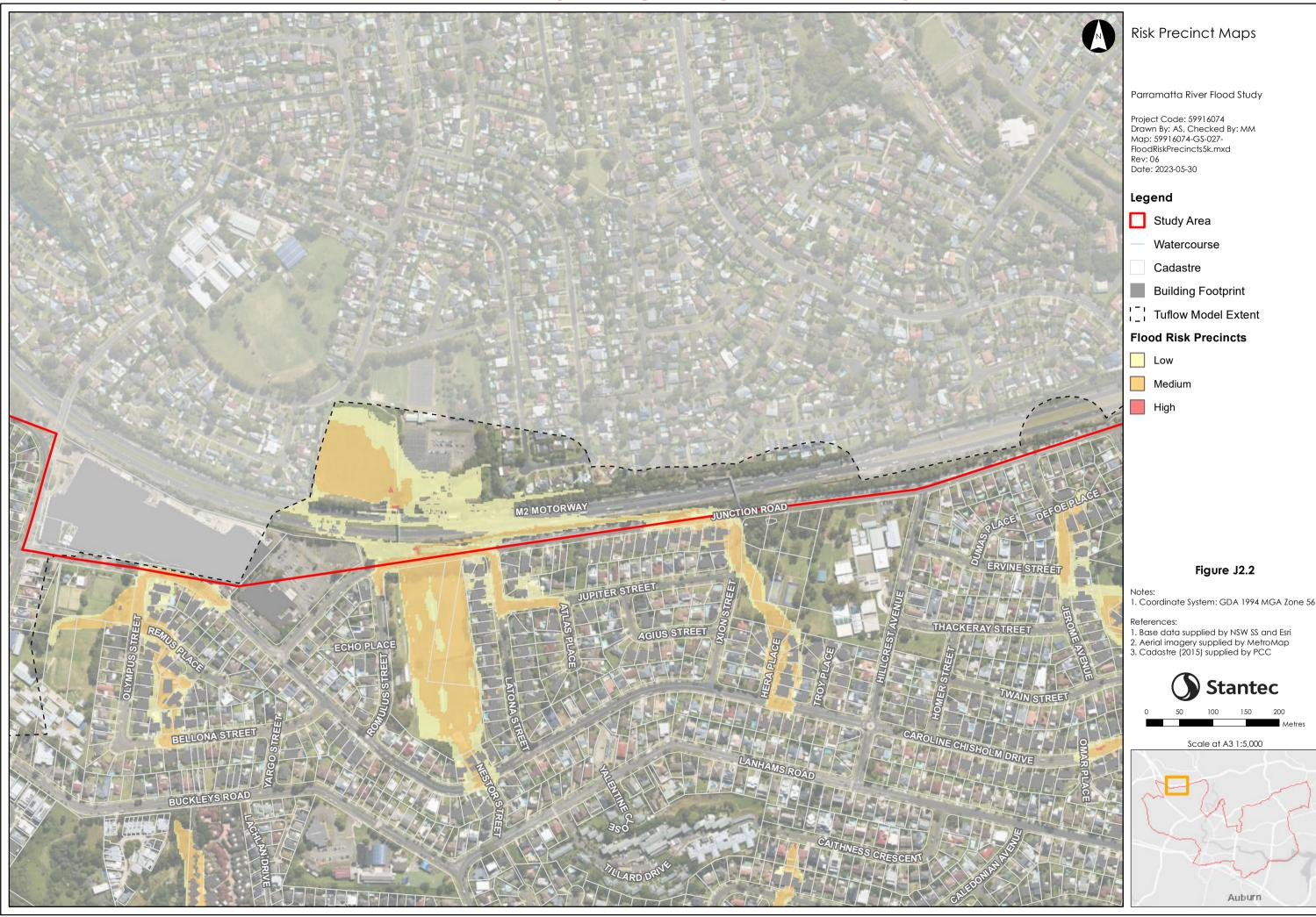


This document has been prepared based on information provided by others as cited in the data sources. Stantec has not verified the accuracy and/or completeness of this information and shall not be responsible for any errors or omissions which may be incorporated herein as a result. **DRAFT - FOR PUBLIC EXHIBITION** 

Study Area	а
------------	---



as a result. Stantec assumes no responsibility for data supplied in electronic format, and the recipient accepts full



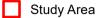
This document has been prepared based on information provided by others as cited in the data sources. Stantec has not verified the accuracy and/or completeness of this information and shall not be responsible **DRAFT - FOR PUBLIC EXHIBITION** responsibility for verifying the accuracy and completeness of the data

### Risk Precinct Maps

### Parramatta River Flood Study

Project Code: 59916074 Drawn By: AS, Checked By: MM Map: 59916074-GS-027-FloodRiskPrecincts5k.mxd Rev: 06 Date: 2023-05-30

### Legend



- Watercourse
- Cadastre
- Building Footprint
- Tuflow Model Extent

### Flood Risk Precincts

- Low Medium
- High

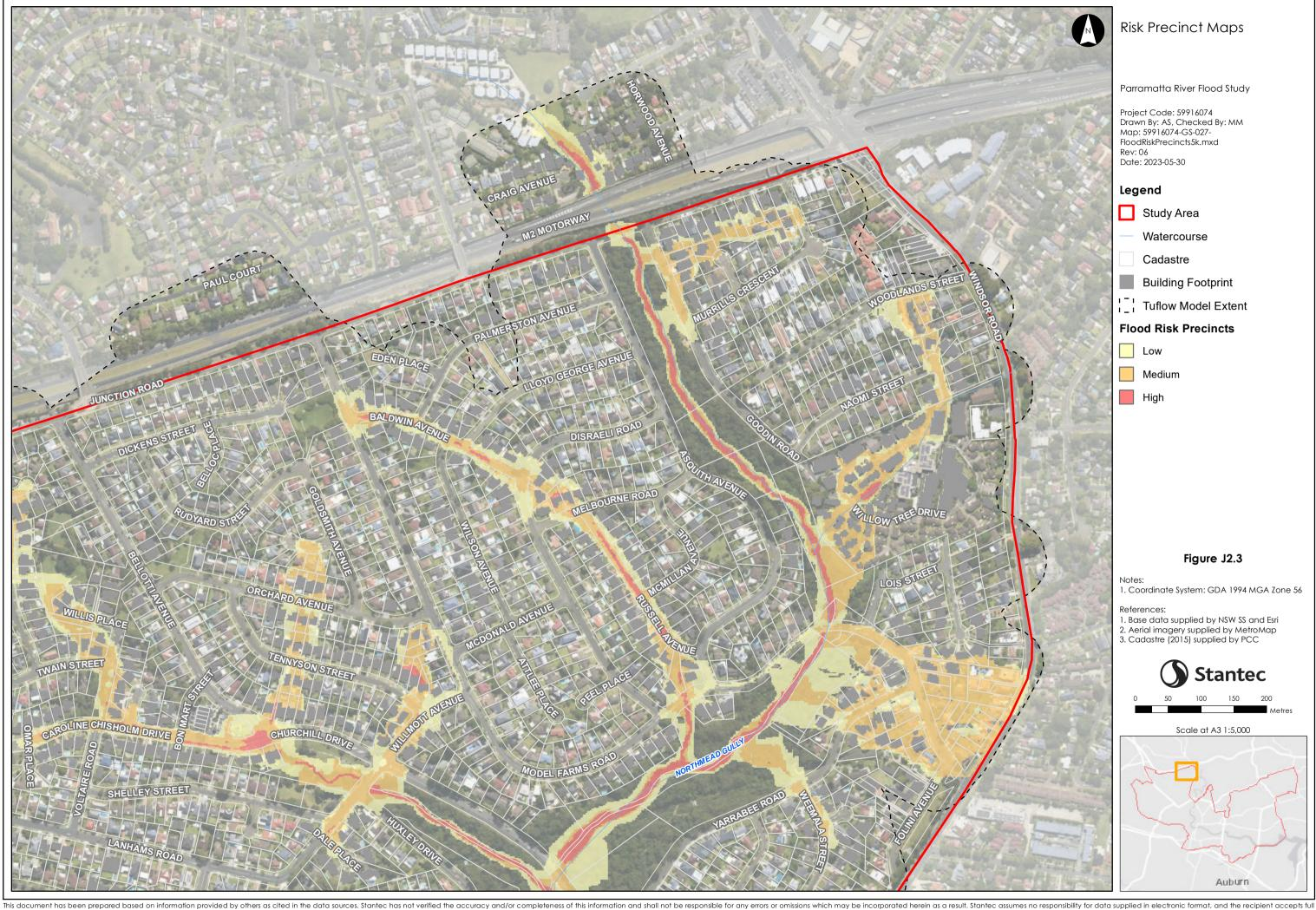
### Figure J2.2

- References:
- Base data supplied by NSW SS and Esri
  Aerial imagery supplied by MetroMap
  Cadastre (2015) supplied by PCC



Scale at A3 1:5,000 Auburn

for any errors or omissions which may be incorporated herein as a result. Stantec assumes no responsibility for data supplied in electronic format, and the recipient accepts full



DRAFT - FOR PUBLIC EXHIBITION esponsibility for verifying the accuracy and completeness of the data

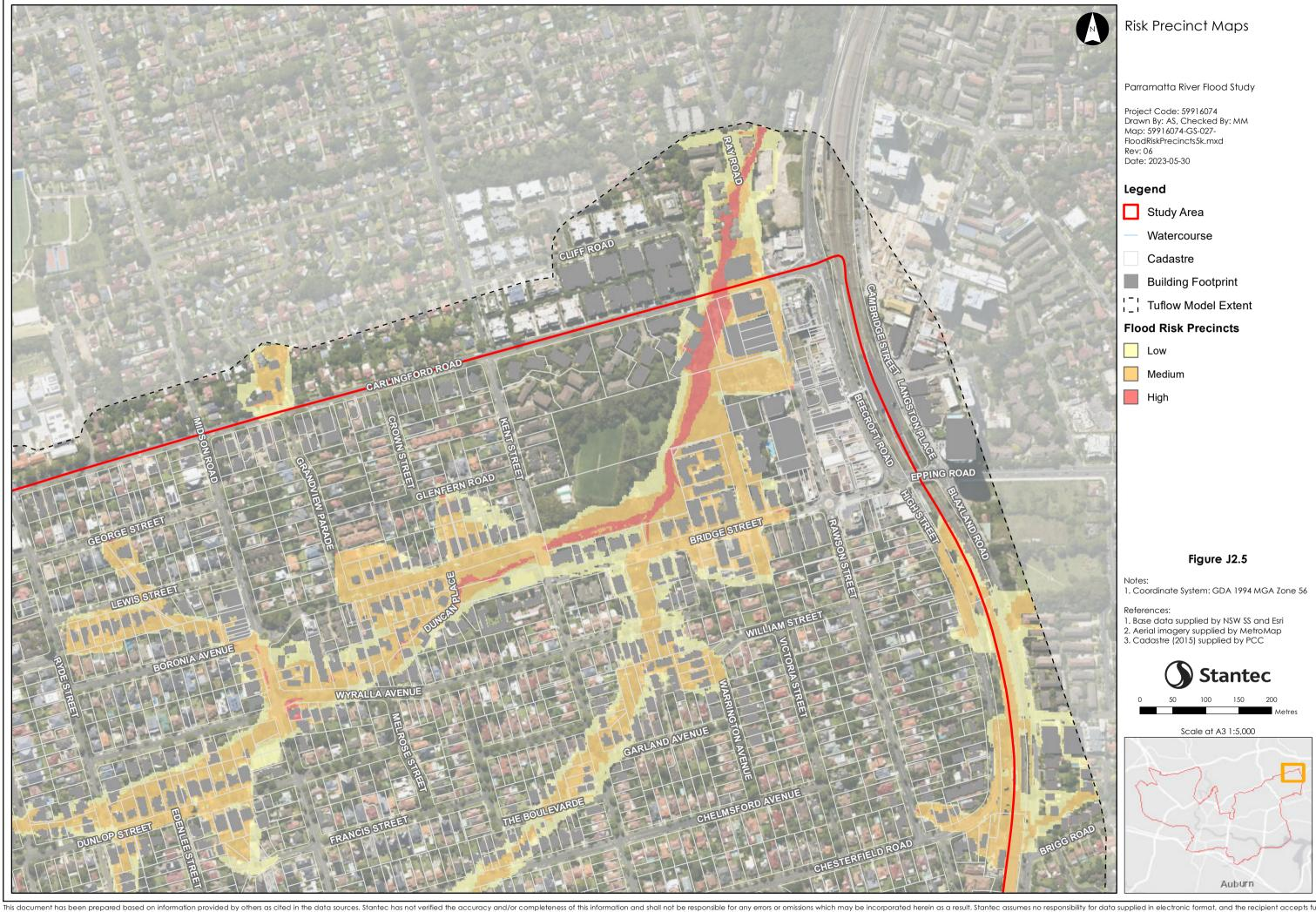




This document has been prepared based on information provided by others as cited in the data sources. Stantec has not verified the accuracy and/or completeness of this information and shall not be responsible for any errors or omissions which may be incorporated herein as a result. Stantec assumes no responsibility for data supplied in electronic format, and the recipient accepts full DRAFT - FOR PUBLIC EXHIBITION





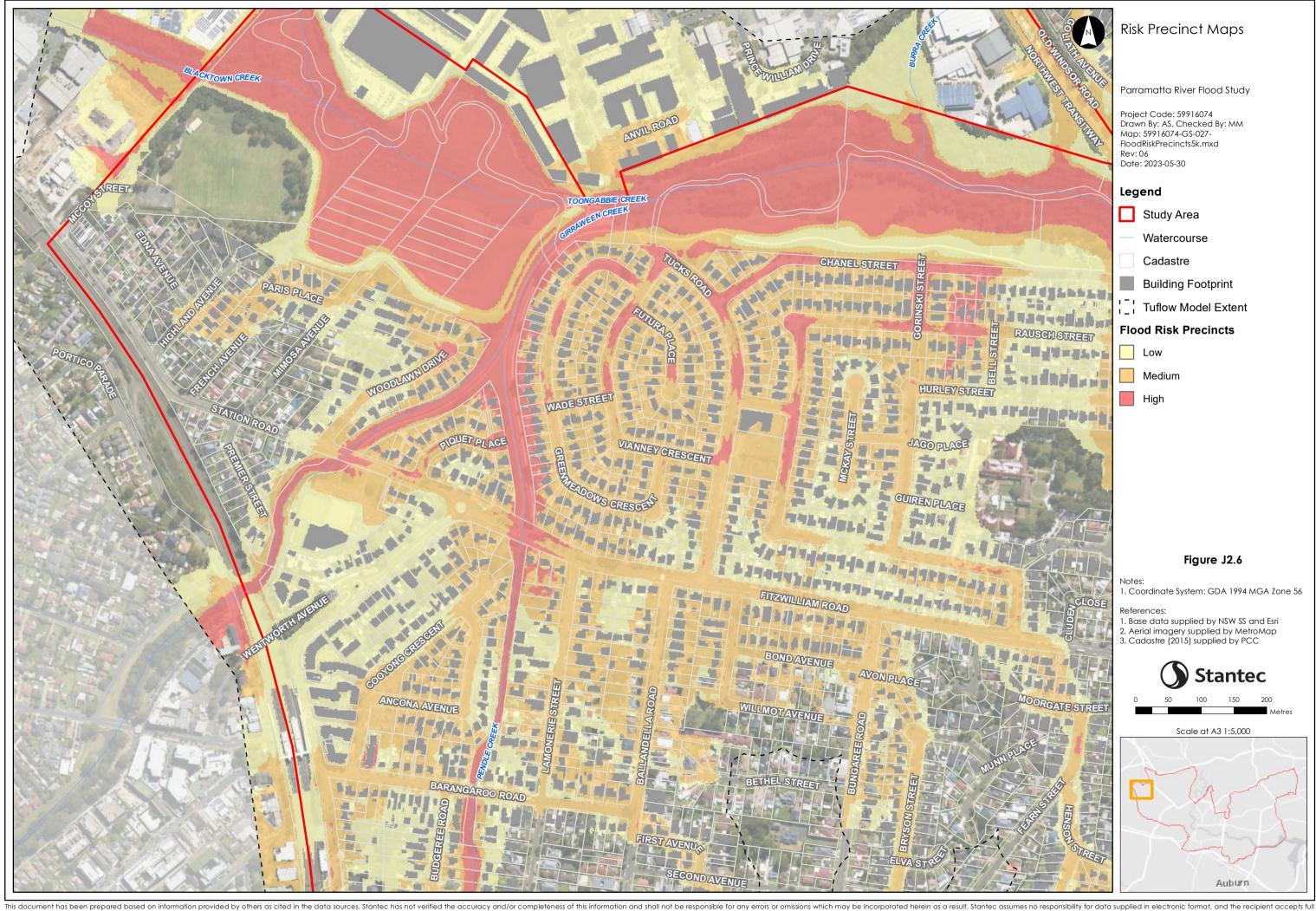


DRAFT - FOR PUBLIC EXHIBITION esponsibility for verifying the accuracy and completeness of the data





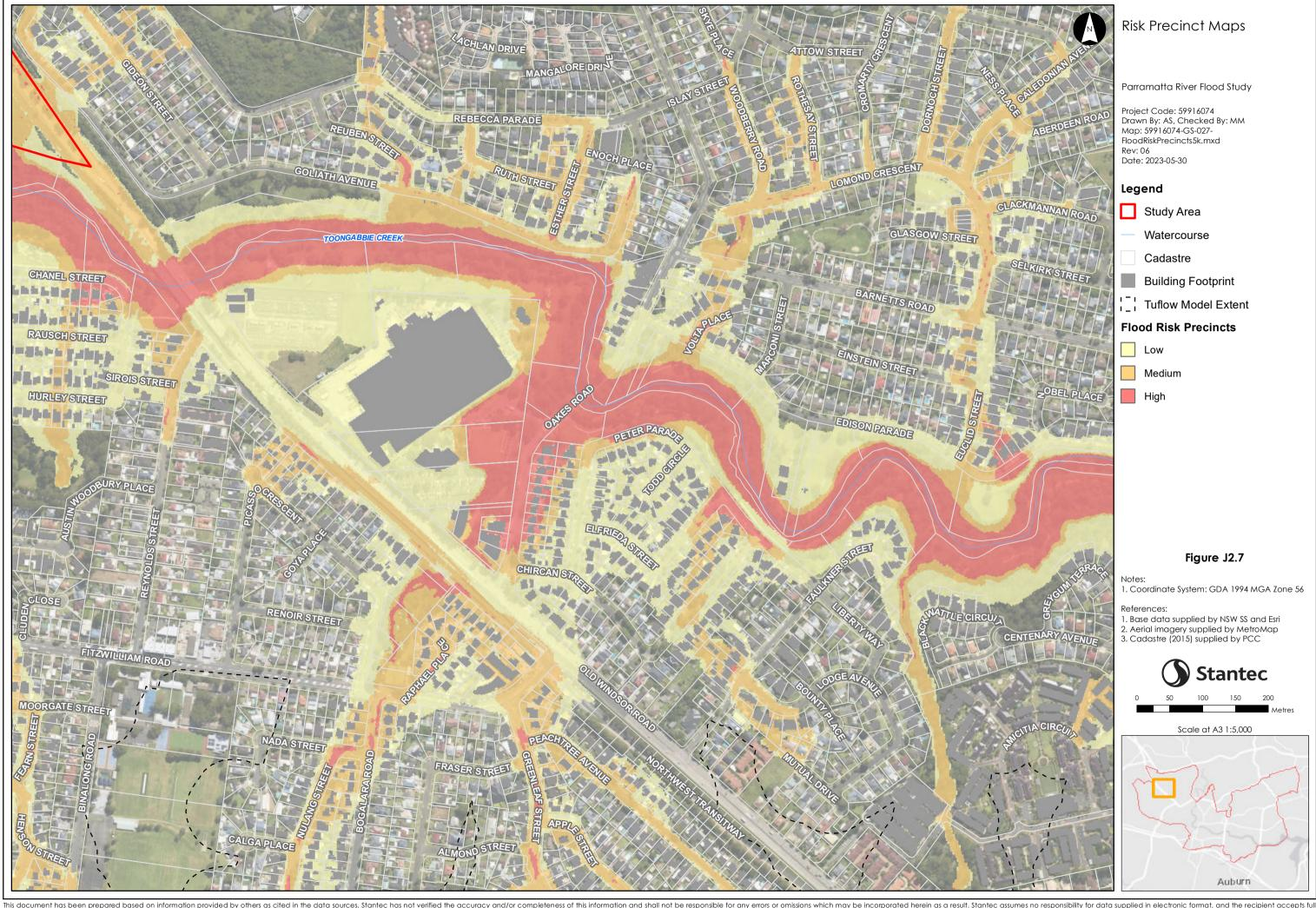
as a result. Stantec assumes no responsibility for data supplied in electronic format, and the recipient accepts full



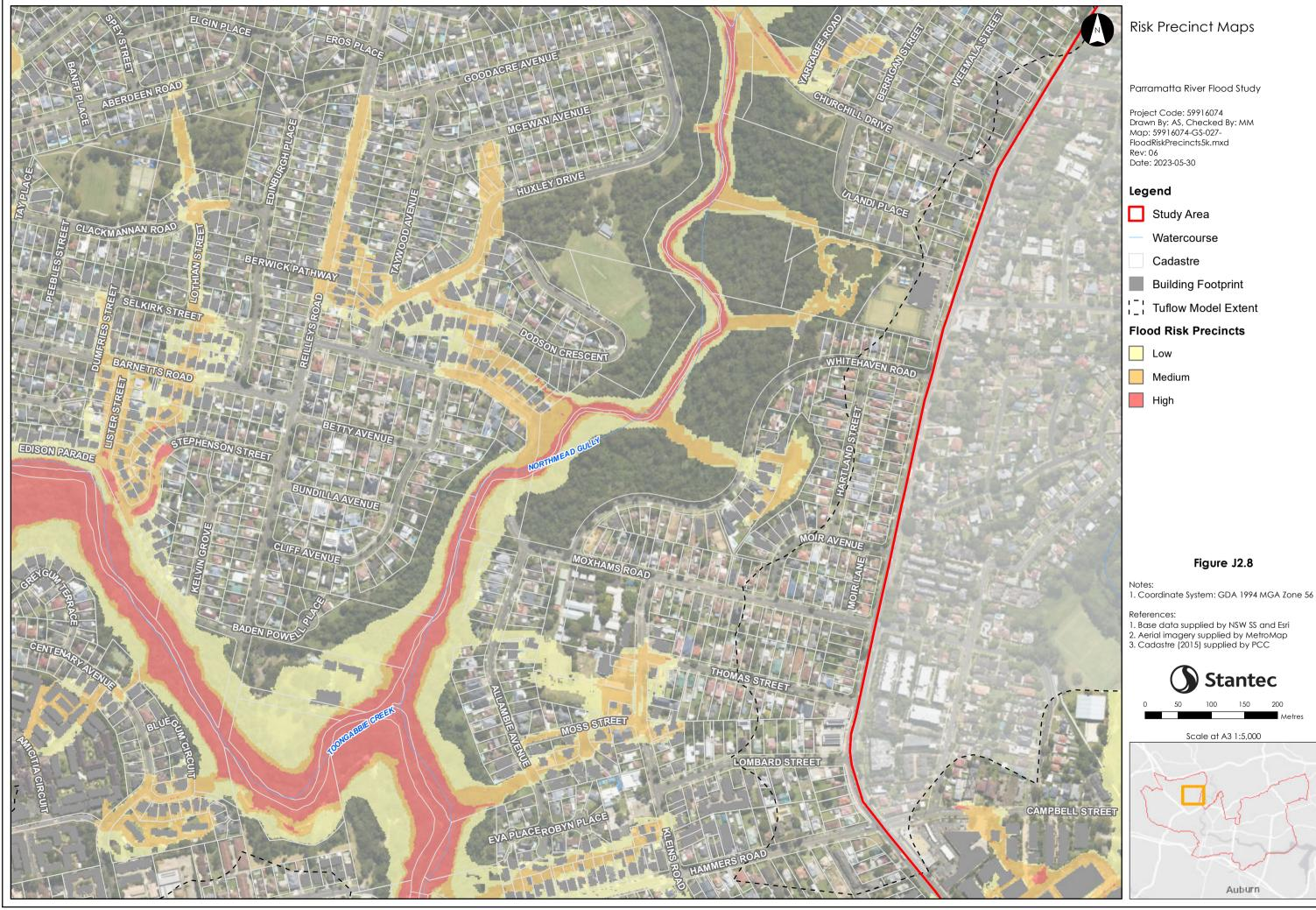
**DRAFT - FOR PUBLIC EXHIBITION** 

esponsibility for verifying the accuracy and completeness of the data

Stantec assumes no responsibility for data supplied in electronic format, and the recipient accepts full



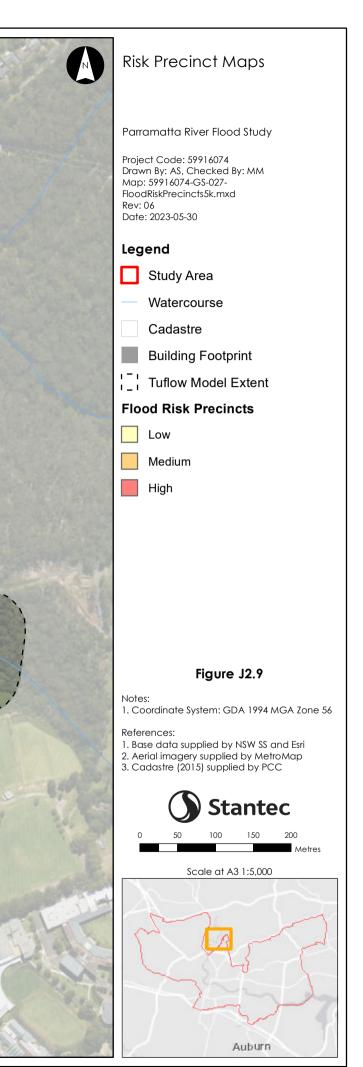
esponsibility for verifying the accuracy and completeness of the data **DRAFT - FOR PUBLIC EXHIBITION** 



This document has been prepared based on information provided by others as cited in the data sources. Stantec has not verified the accuracy and/or compl teness of this information and shall not be responsible for any errors or omissions which may be incorporated herein as a result. Stantec assumes no responsibility for data supplied in electronic format, and the recipient accepts ful esponsibility for verifying the accuracy and completeness of the date **DRAFT - FOR PUBLIC EXHIBITION** 



This document has been prepared based on information provided by others as cited in the data sources. Stantec has not verified the accuracy and/or completeness of this information and shall not be responsible for any errors or omissions which may be incorporated herein as a result. Stantec assumes no responsibility for data supplied in electronic format, and the recipient accepts full DRAFT - FOR PUBLIC EXHIBITION





This document has been prepared based on information provided by others as cited in the data sources. Stantec has not verified the accuracy and/or completeness of this information and shall not be responsible for any errors or omissions which may be incorporated he responsibility for verifying the accuracy and completeness of the data **DRAFT - FOR PUBLIC EXHIBITION** 

### Risk Precinct Maps

### Parramatta River Flood Study

Project Code: 59916074 Drawn By: AS, Checked By: MM Map: 59916074-GS-027-FloodRiskPrecincts5k.mxd Rev: 06 Date: 2023-05-30

### Legend



- Watercourse
- Cadastre
- Building Footprint
- Tuflow Model Extent

### **Flood Risk Precincts**

Low Medium High

Figure J2.10

1. Coordinate System: GDA 1994 MGA Zone 56

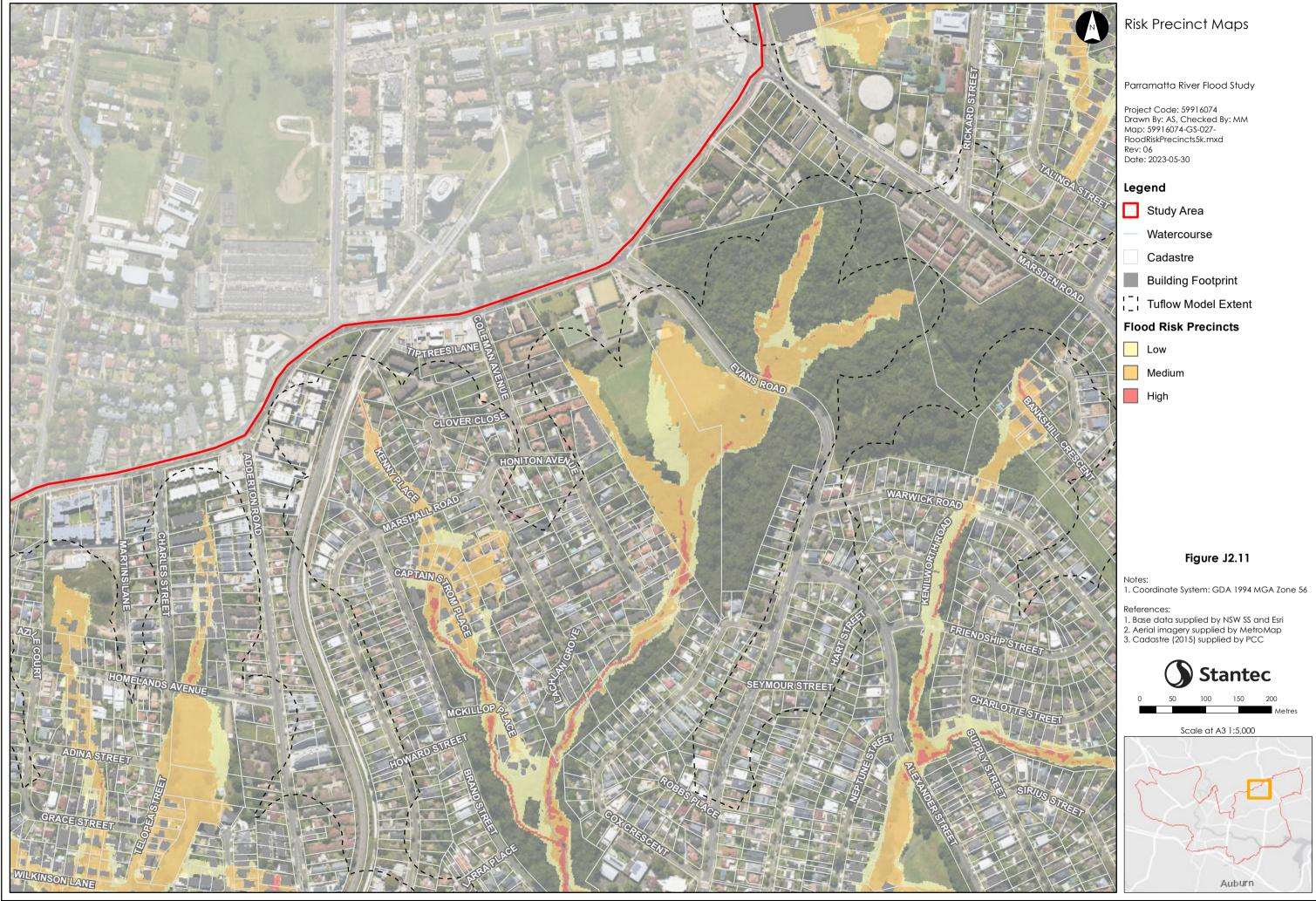
Notes:

- References:
- Base data supplied by NSW SS and Esri
  Aerial imagery supplied by MetroMap
  Cadastre (2015) supplied by PCC



Scale at A3 1:5,000 Auburn

as a result. Stantec assumes no responsibility for data supplied in electronic format, and the recipient accepts full



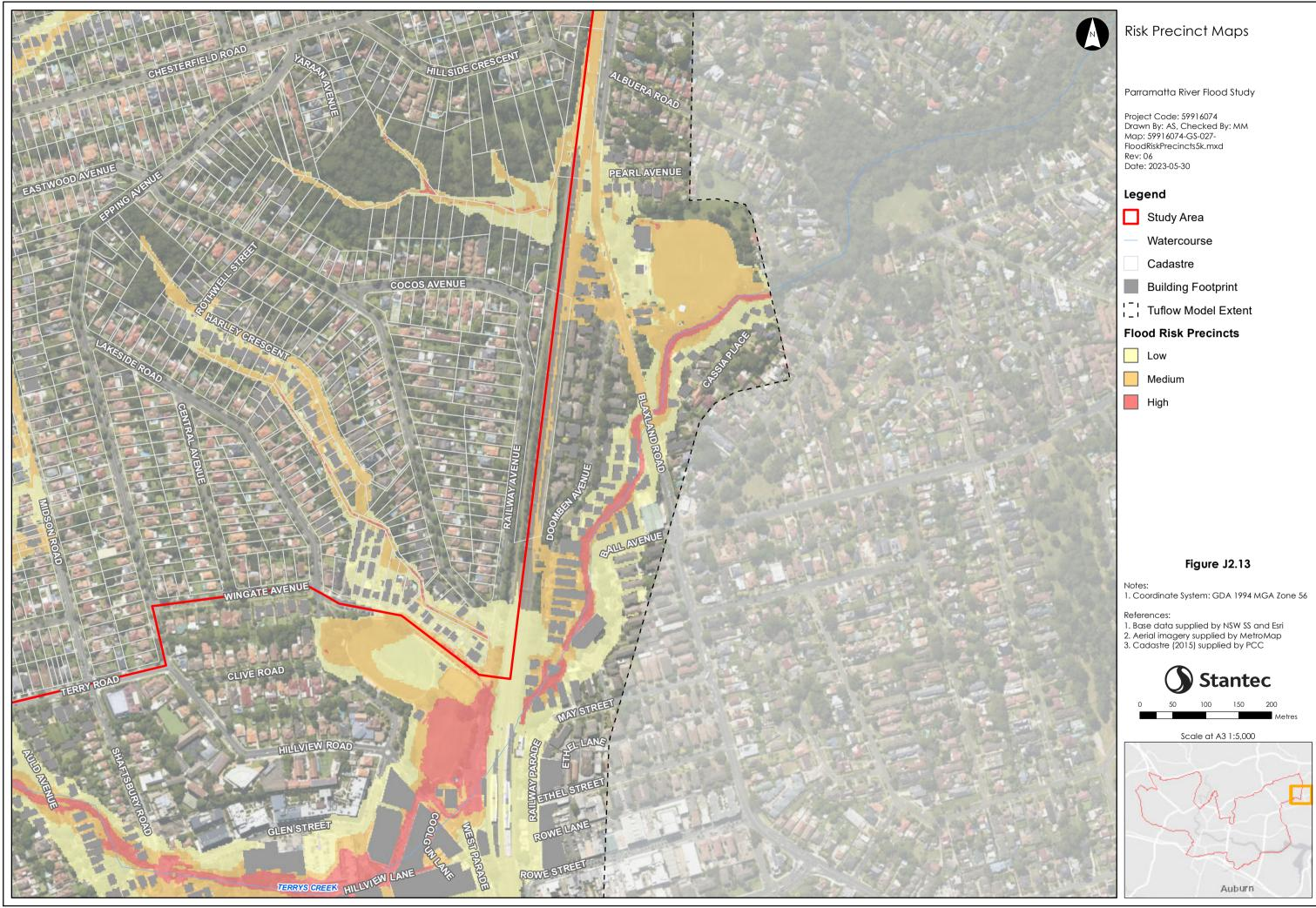
esponsibility for verifying the accuracy and completeness of the data **DRAFT - FOR PUBLIC EXHIBITION** 



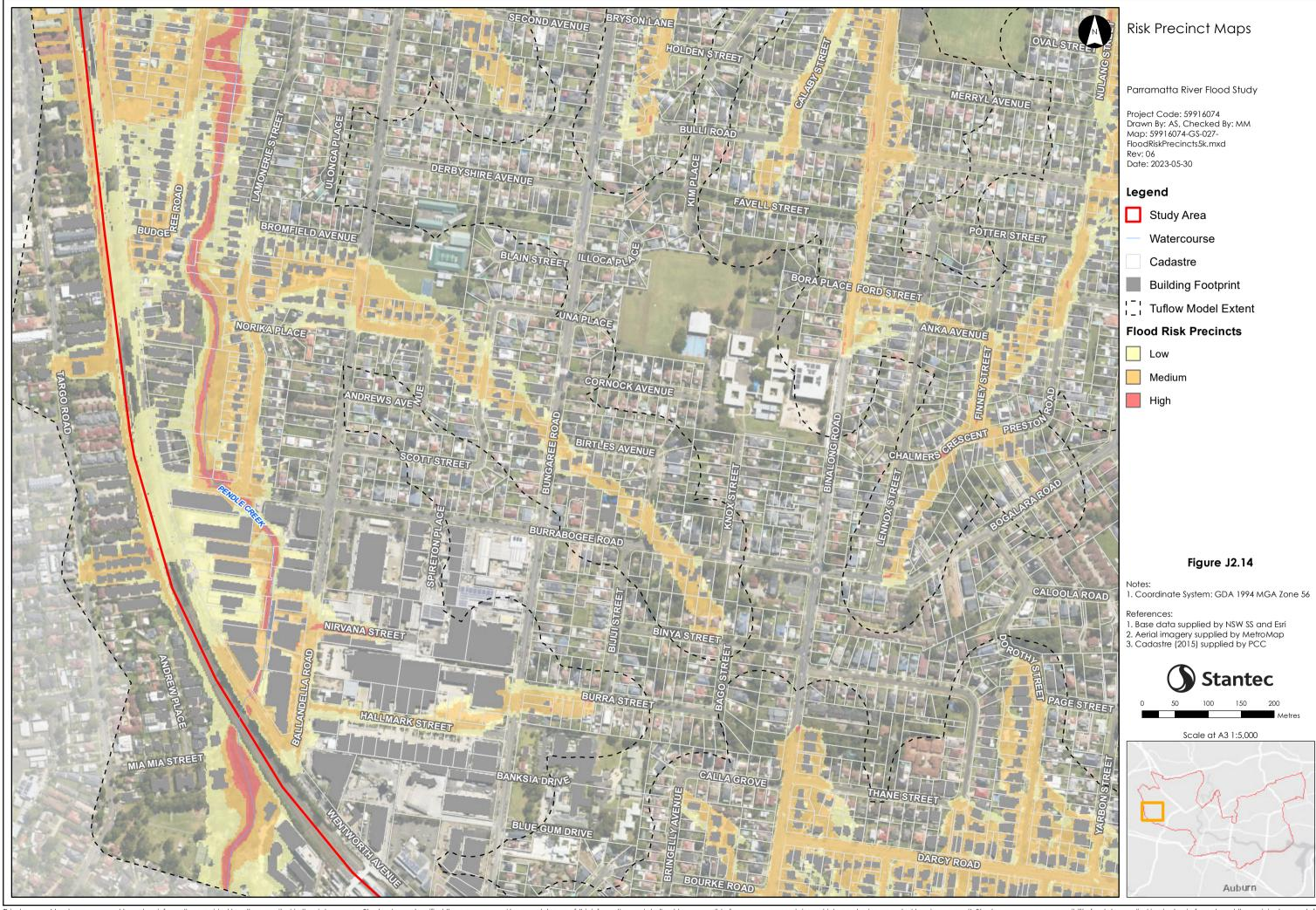


This document has been prepared based on information provided by others as cited in the data sources. Stantec has not verified the accuracy and/or comple teness of this information and shall not be responsible for any errors or omissions which may be incorporated herein as a result. Stantec assumes no responsibility for data supplied in electronic format, and the recipient accepts ful DRAFT - FOR PUBLIC EXHIBITION onsibility for verifying the accuracy and completeness of the date



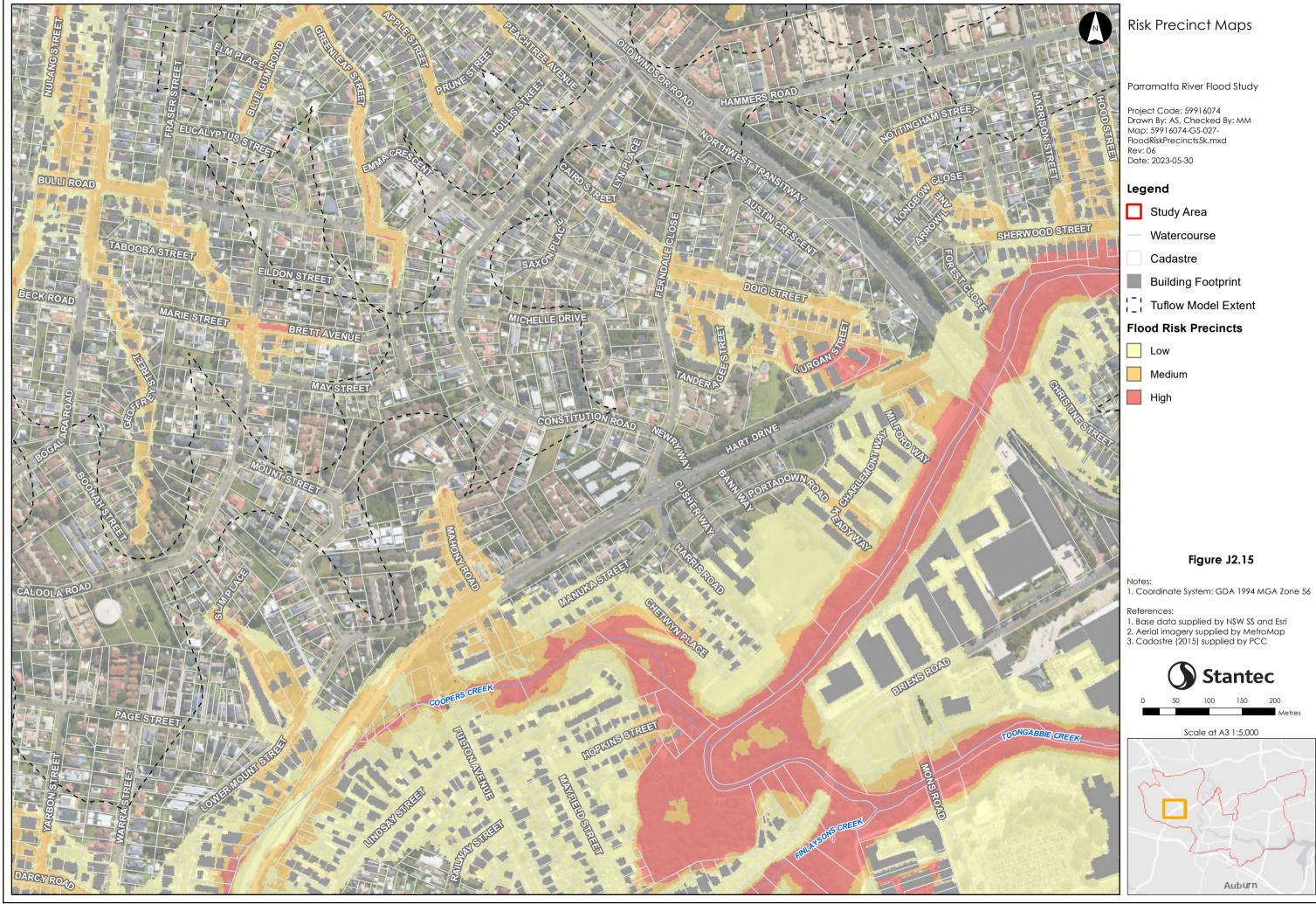


responsibility for verifying the accuracy and completeness of the data **DRAFT - FOR PUBLIC EXHIBITION** 

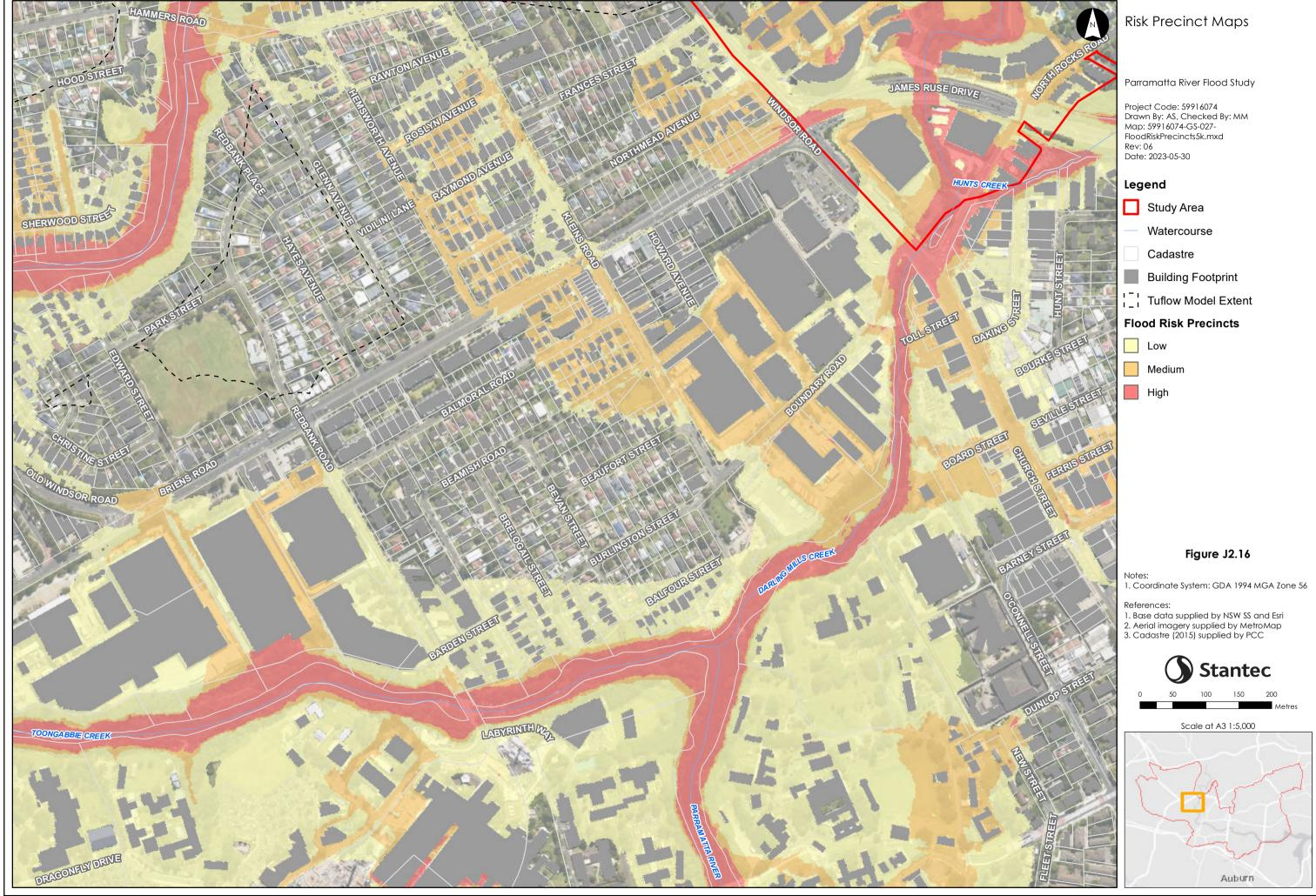


This document has been prepared based on information provided by others as cited in the data sources. Stantec has not verified the accuracy and/or completeness of this information and shall not be responsible for any errors or omissions which may be incorporated herein as a result responsibility for verifying the accuracy and completeness of the data.

for any errors or omissions which may be incorporated herein as a result. Stantec assumes no responsibility for data supplied in electronic format, and the recipient accepts full

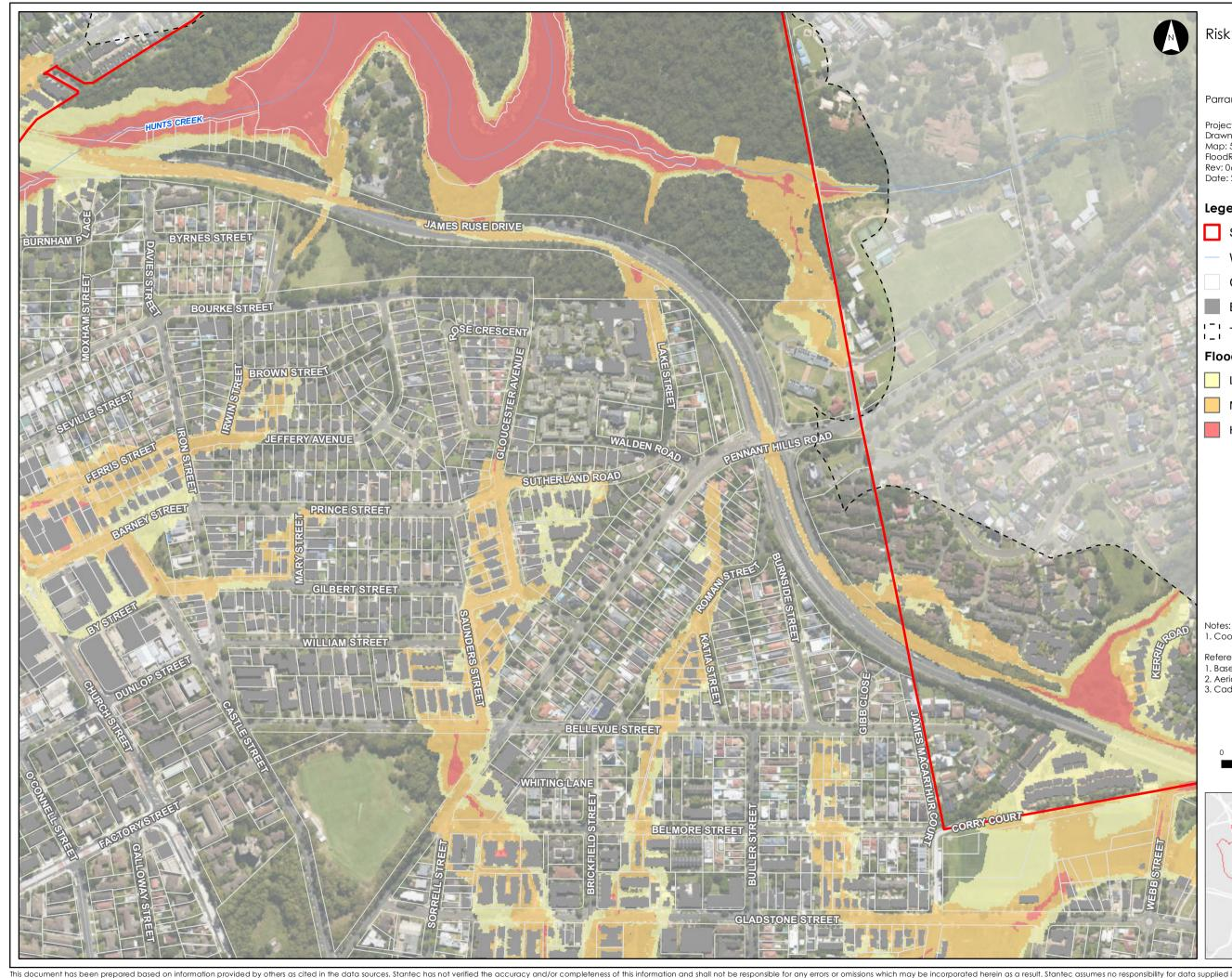


This document has been prepared based on information provided by others as cited in the data sources. Stantec has not verified the accuracy and/or completeness of this information and shall not be responsible for any errors or omissions which may be incorporated herein as a result. Stantec assumes no responsibility for data supplied in electronic format, and the recipient accepts full **DRAFT - FOR PUBLIC EXHIBITION** 



This document has been prepared based on information provided by others as cited in the data sources. Stantec has not verified the accuracy and/or completeness of this information and shall not be responsible for any errors or omissions which may be incorporated herein as a result. Stantec assumes no responsibility for data supplied in electronic format, and the recipient accepts full DRAFT - FOR PUBLIC EXHIBITION





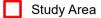
This document has been prepared based on information provided by others as cited in the data sources. Stantec has not verified the accuracy and/or completeness of this information and shall not be responsible for any errors or omissions which may be incorporated herein as a result. Stantec assumes no responsibility for data supplied in electronic format, and the recipient accepts full responsibility for verifying the accuracy and completeness of the data.

### Risk Precinct Maps

### Parramatta River Flood Study

Project Code: 59916074 Drawn By: AS, Checked By: MM Map: 59916074-GS-027-FloodRiskPrecincts5k.mxd Rev: 06 Date: 2023-05-30

### Legend



- Watercourse
- Cadastre
- **Building Footprint**
- Tuflow Model Extent

### **Flood Risk Precincts**

- Low Medium
- High

### Figure J2.17

1. Coordinate System: GDA 1994 MGA Zone 56

- References:
- Base data supplied by NSW SS and Esri
  Aerial imagery supplied by MetroMap
  Cadastre (2015) supplied by PCC

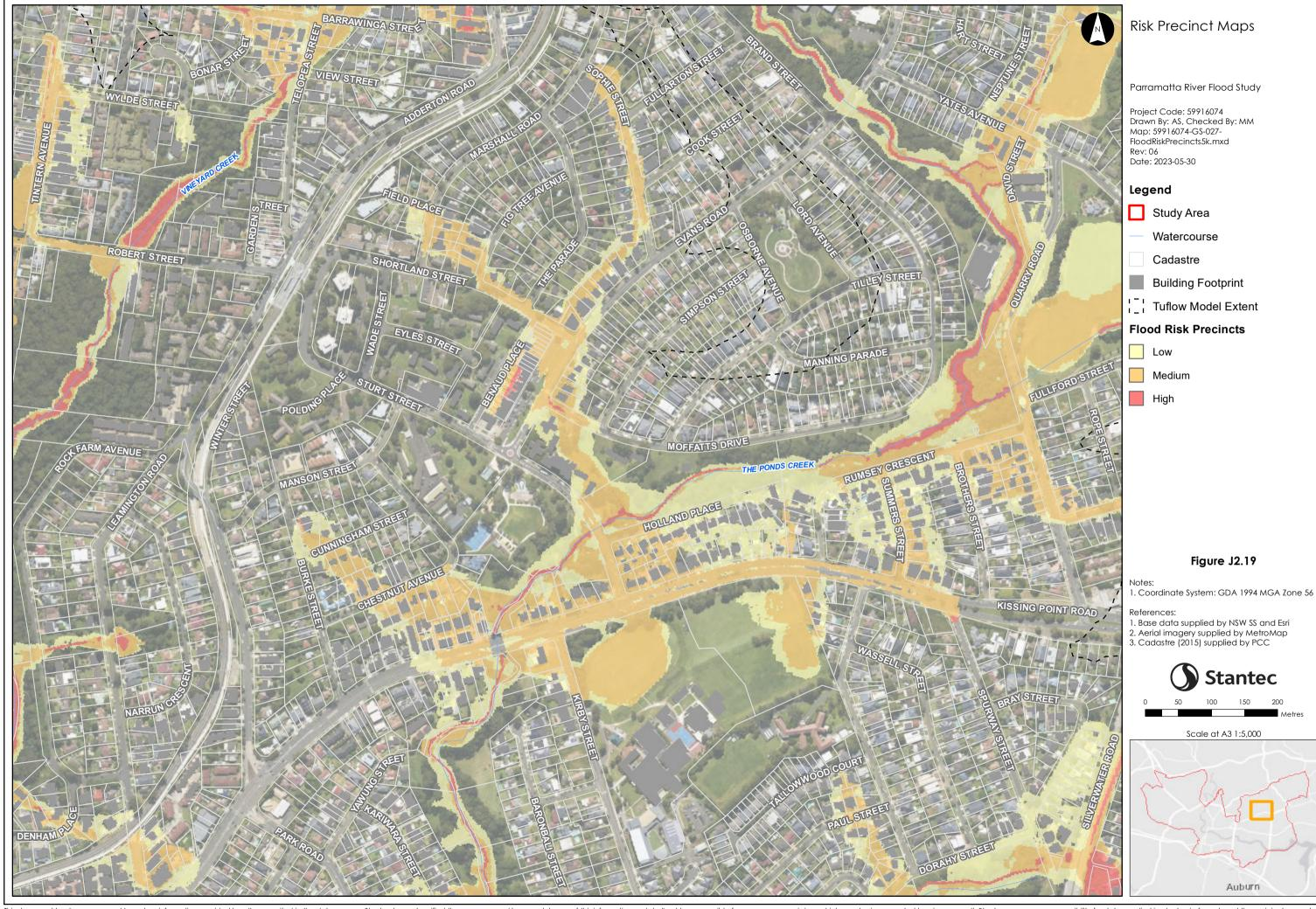


Scale at A3 1:5,000 Auburn



This document has been prepared based on information provided by others as cited in the data sources. Stantec has not verified the accuracy and/or completeness of this information and shall not be responsible for any errors or omissions which may be incorporated herein as a result. Star responsibility for verifying the accuracy and completeness of the data.

for any errors or omissions which may be incorporated herein as a result. Stantec assumes no responsibility for data supplied in electronic format, and the recipient accepts full



DRAFT - FOR PUBLIC EXHIBITION sponsibility for verifying the accuracy and completeness of the data

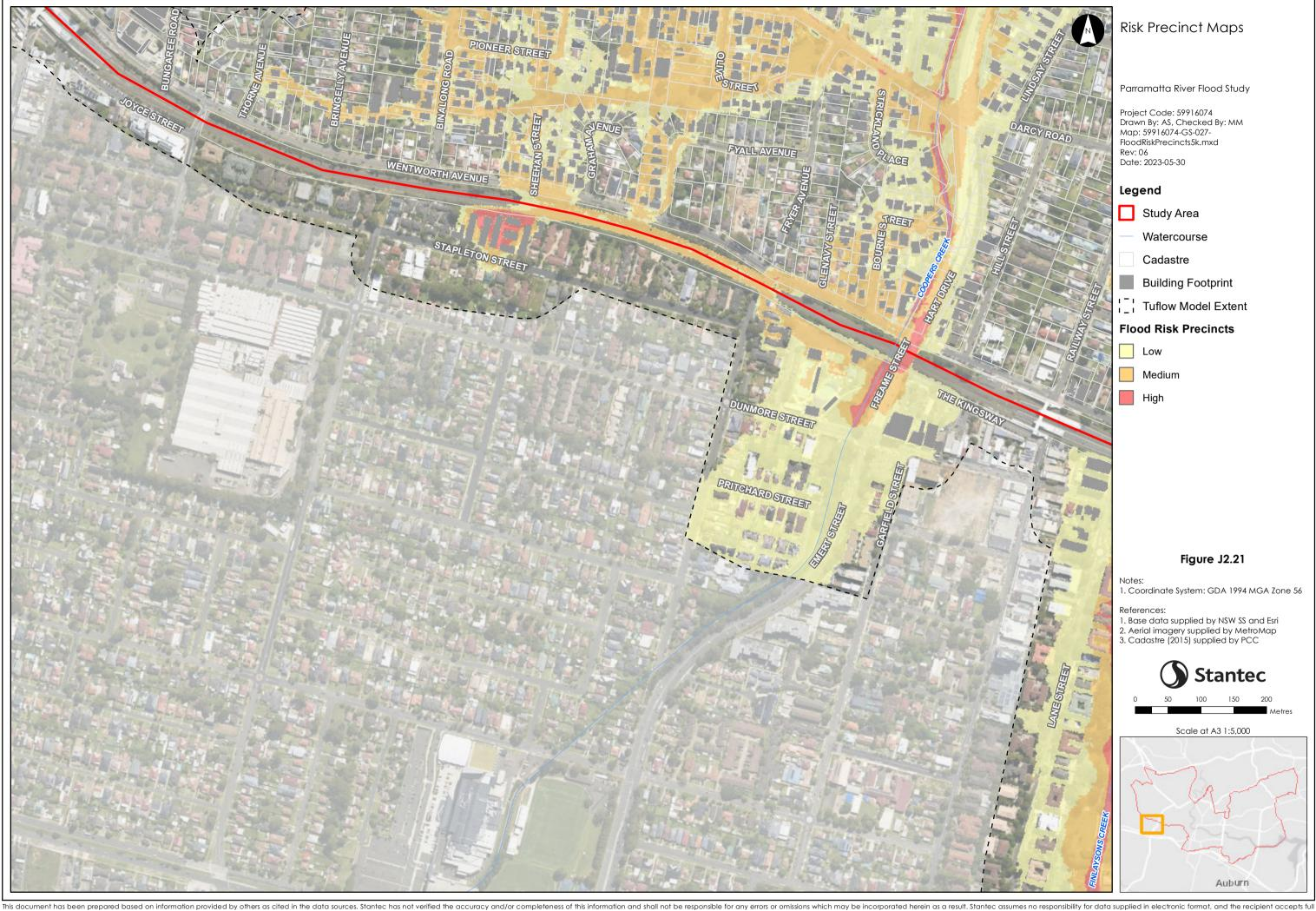


**DRAFT - FOR PUBLIC EXHIBITION** 

responsibility for verifying the accuracy and completeness of the data

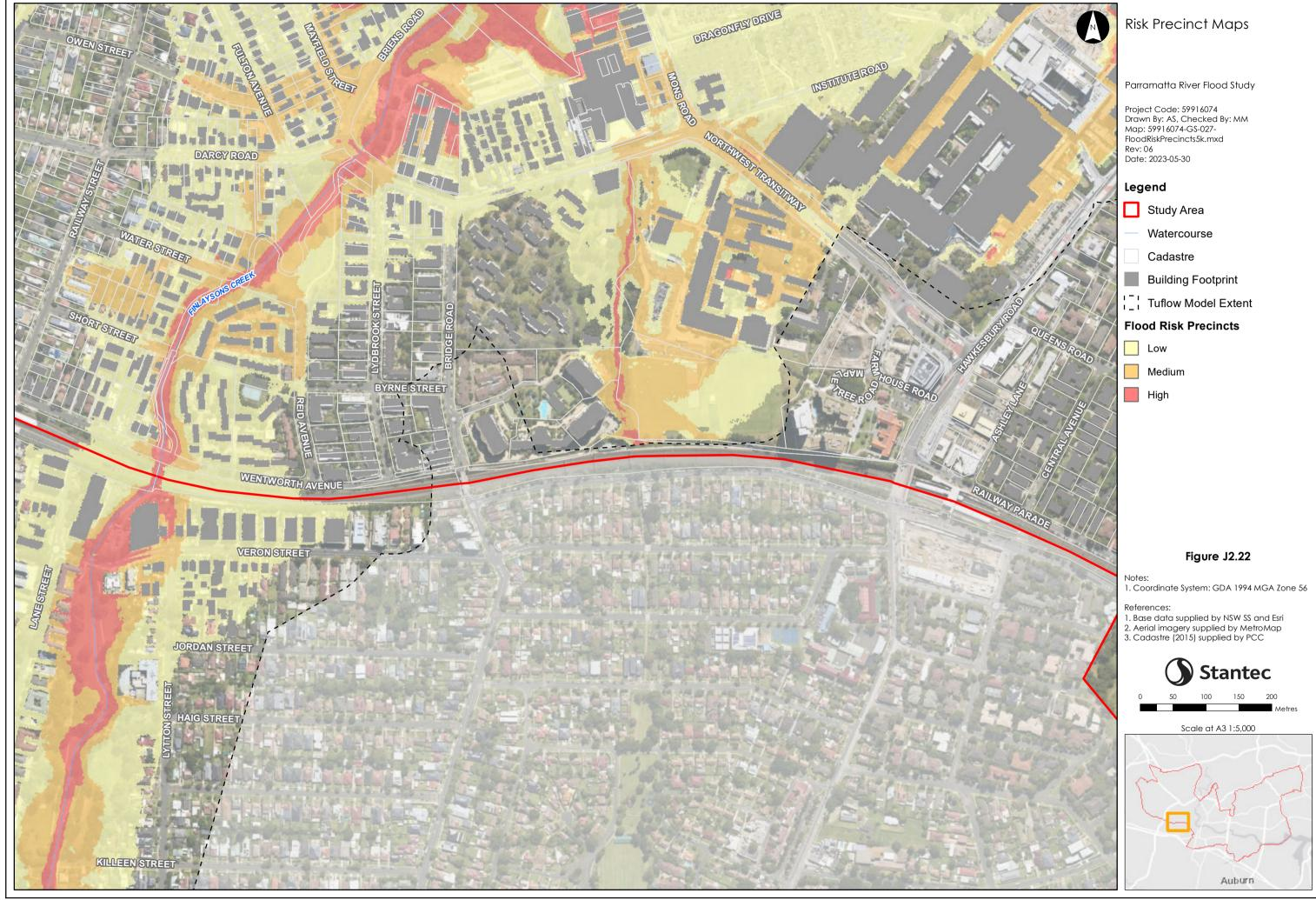






DRAFT - FOR PUBLIC EXHIBITI ON

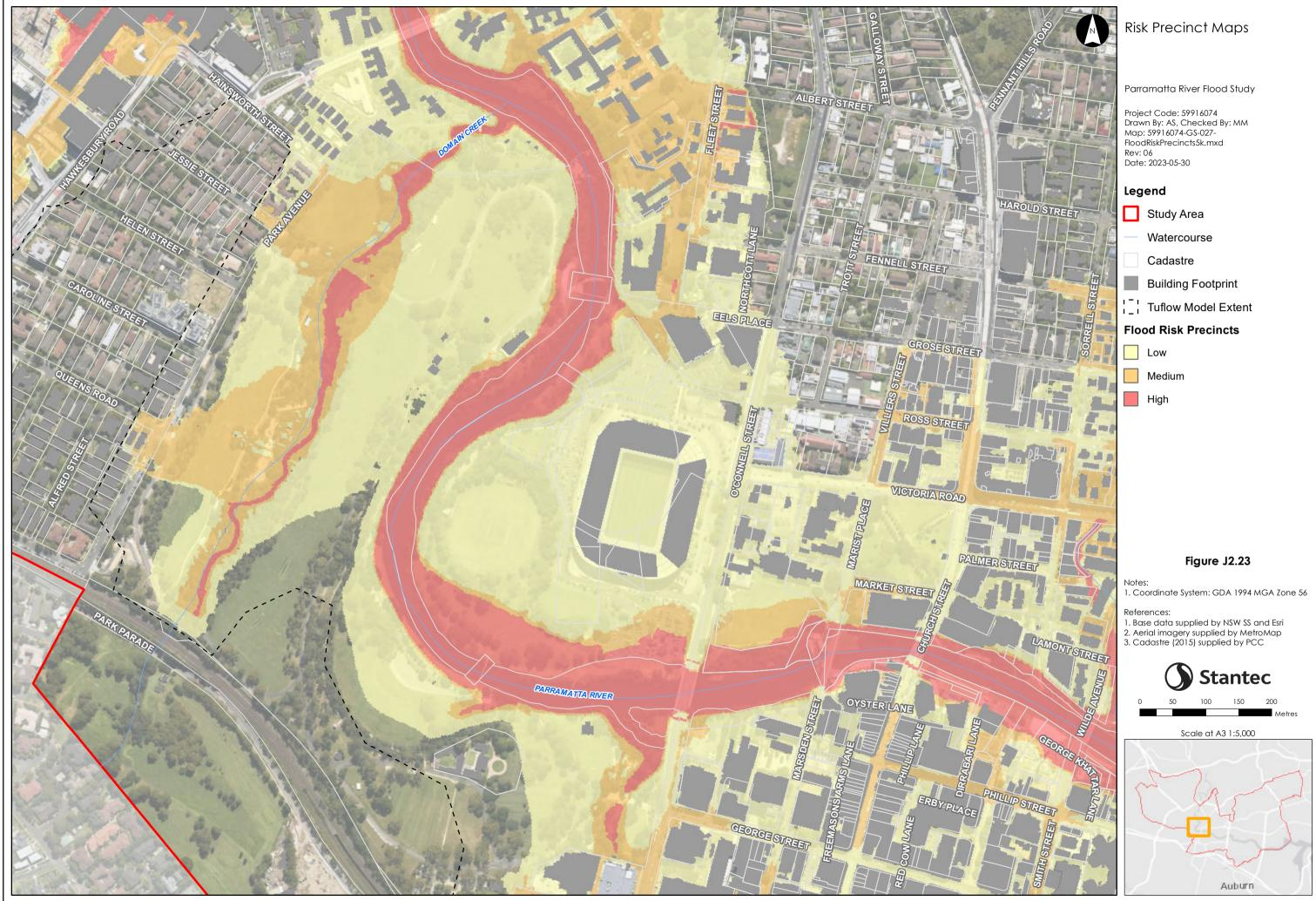
responsibility for verifying the accuracy and completeness of the data



**DRAFT - FOR PUBLIC EXHIBITION** 

responsibility for verifying the accuracy and completeness of the data

This document has been prepared based on information provided by others as cited in the data sources. Stantec has not verified the accuracy and/or completeness of this information and shall not be responsibility for data supplied in electronic format, and the recipient accepts full

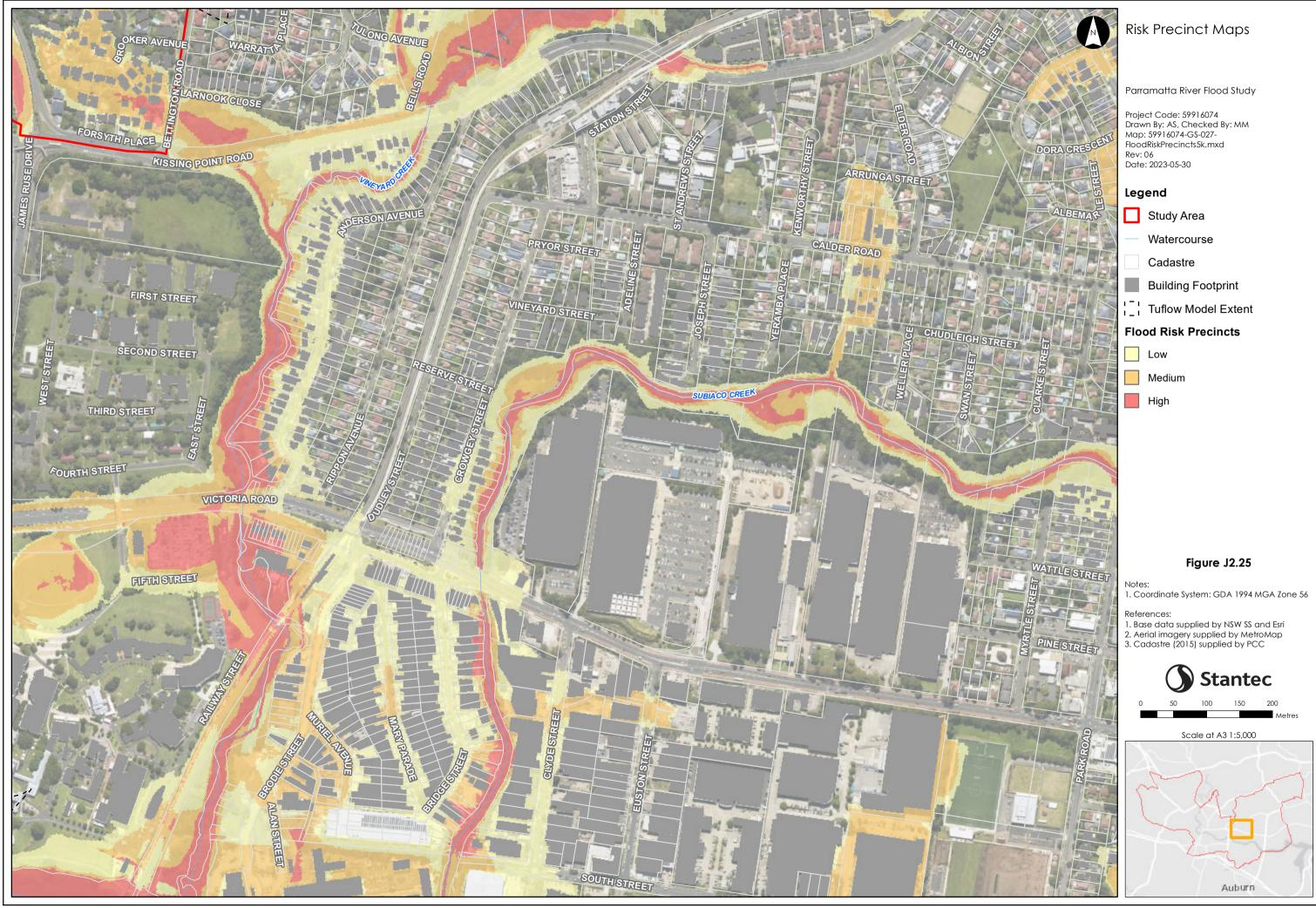


DRAFT - FOR PUBLIC EXHIBITION responsibility for verifying the accuracy and completeness of the data



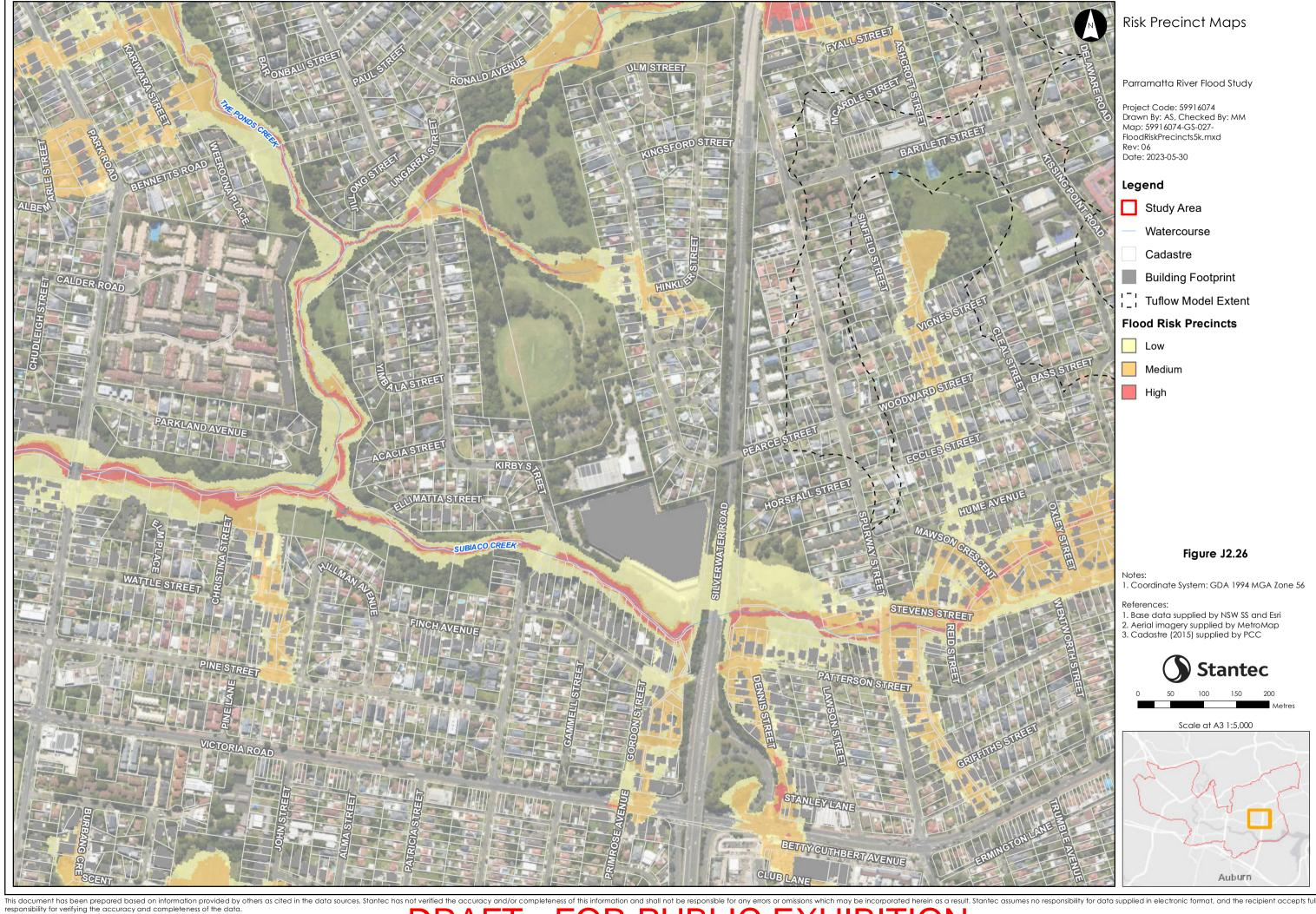
This document has been prepared based on information provided by others as cited in the data sources. Stantec has not verified the accuracy and/or completeness of this information and shall not be responsible for any errors or omissions which may be incorporated herein as a result. **DRAFT - FOR PUBLIC EXHIBITION** 

as a result. Stantec assumes no responsibility for data supplied in electronic format, and the recipient accepts full



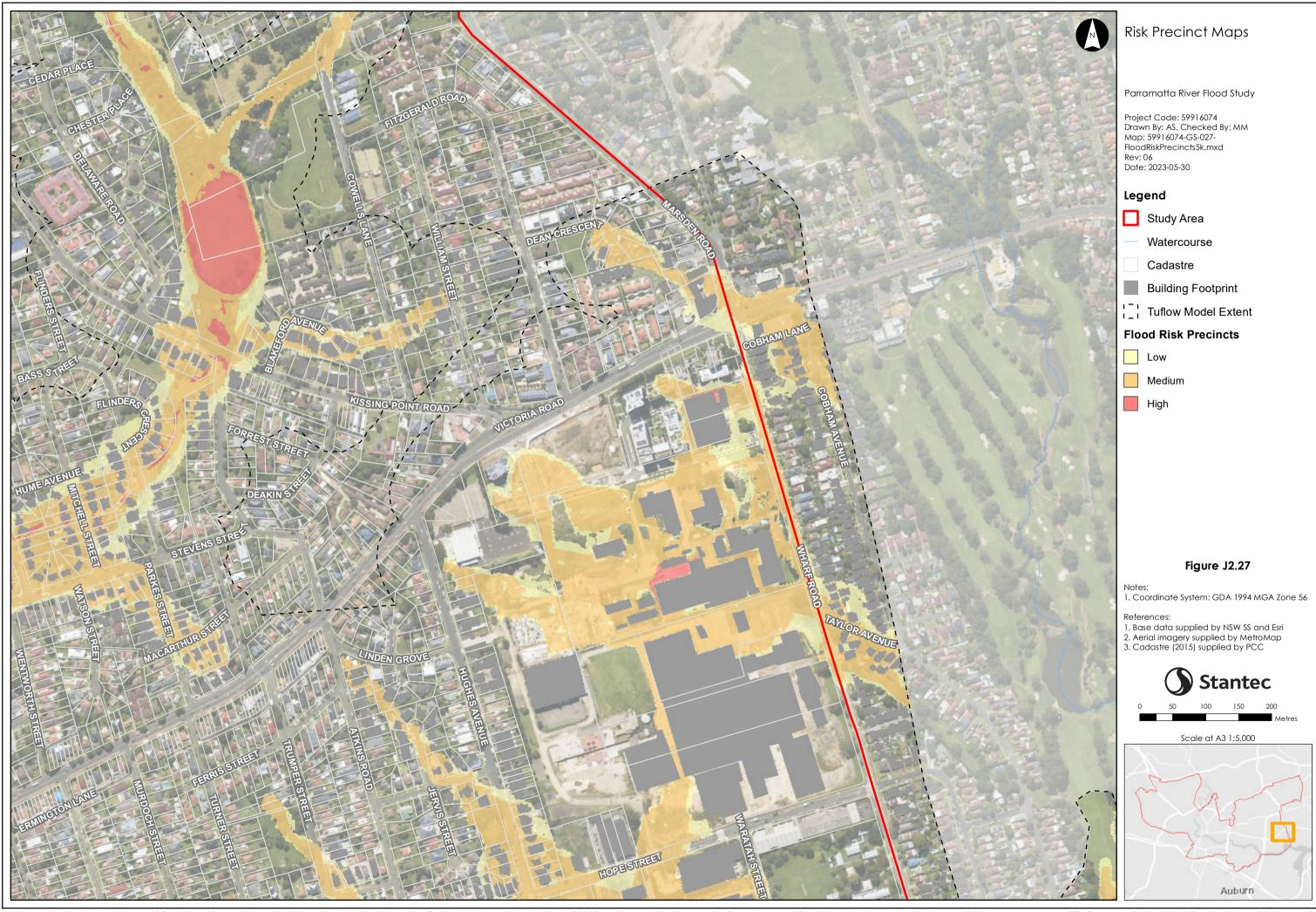
This document has been prepared based on information provided by others as cited in the data sources. Stantec has not verified the accuracy and/or completeness of this information and shall not be responsible for any errors or omissions which may be incorporated herein as a result. Stantec assumes no responsibility for data supplied in electronic format, and the recipient accepts full DRAFT - FOR PUBLIC EXHIBITION





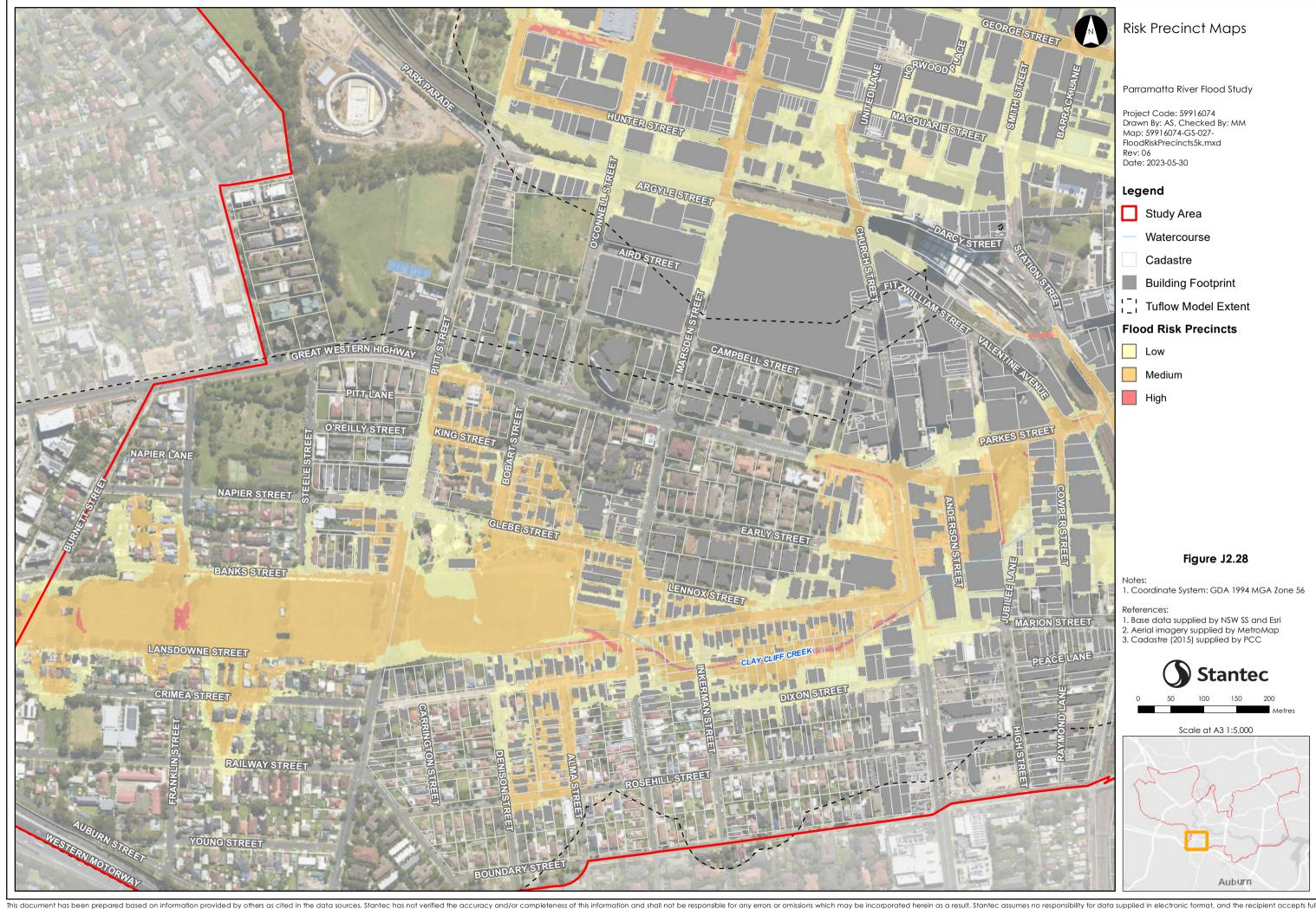
DRAFT - FOR PUBLIC EXHIBITION





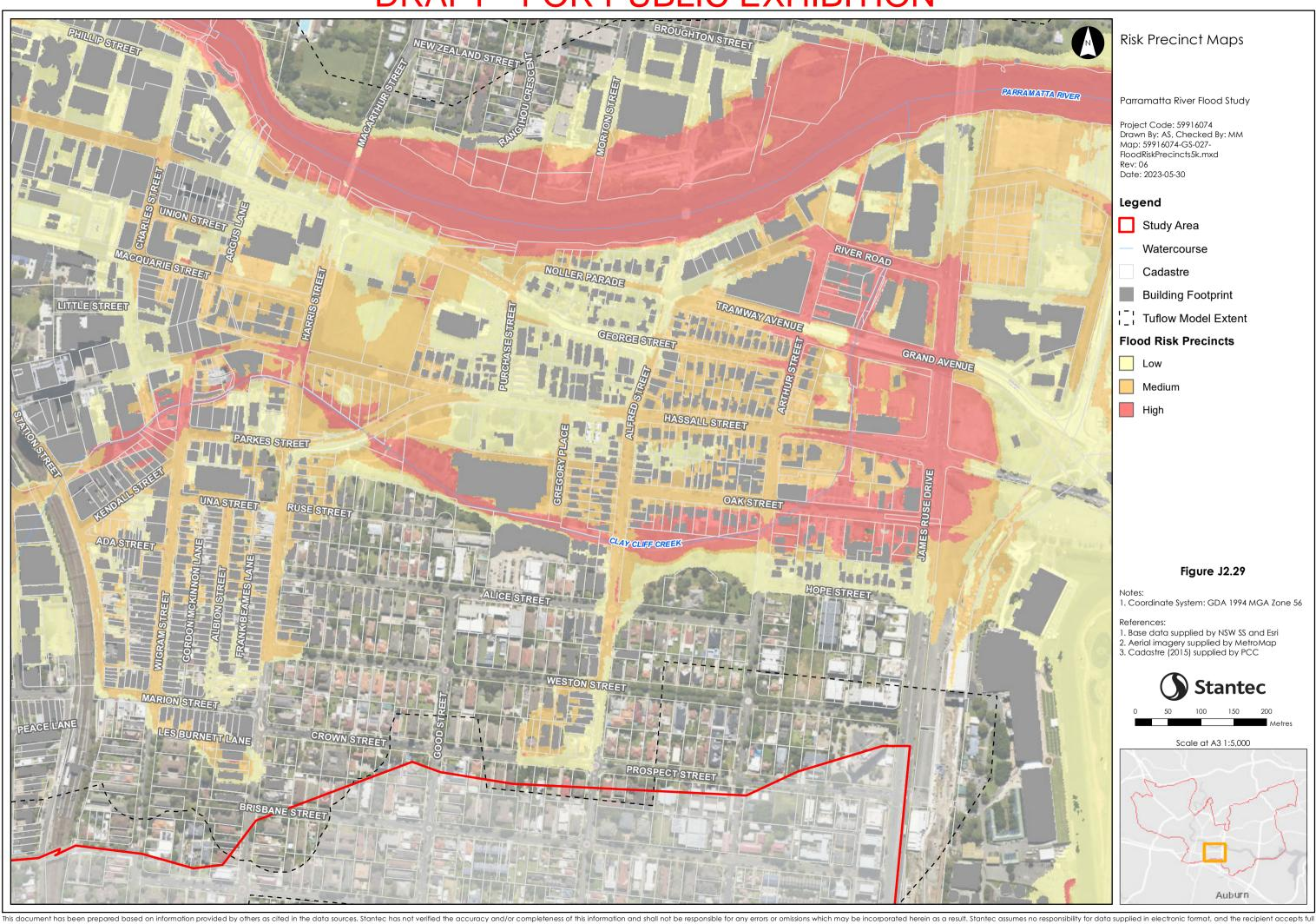
This document has been prepared based on information provided by others as cited in the data sources. Stantec has not verified the accuracy and/or completeness of this information and shall not be responsible for any errors or omissions which may be incorporated herein as a result. Stantec assumes no responsibility for data supplied in electronic format, and the recipient accepts full DRAFT - FOR PUBLIC EXHIBITION





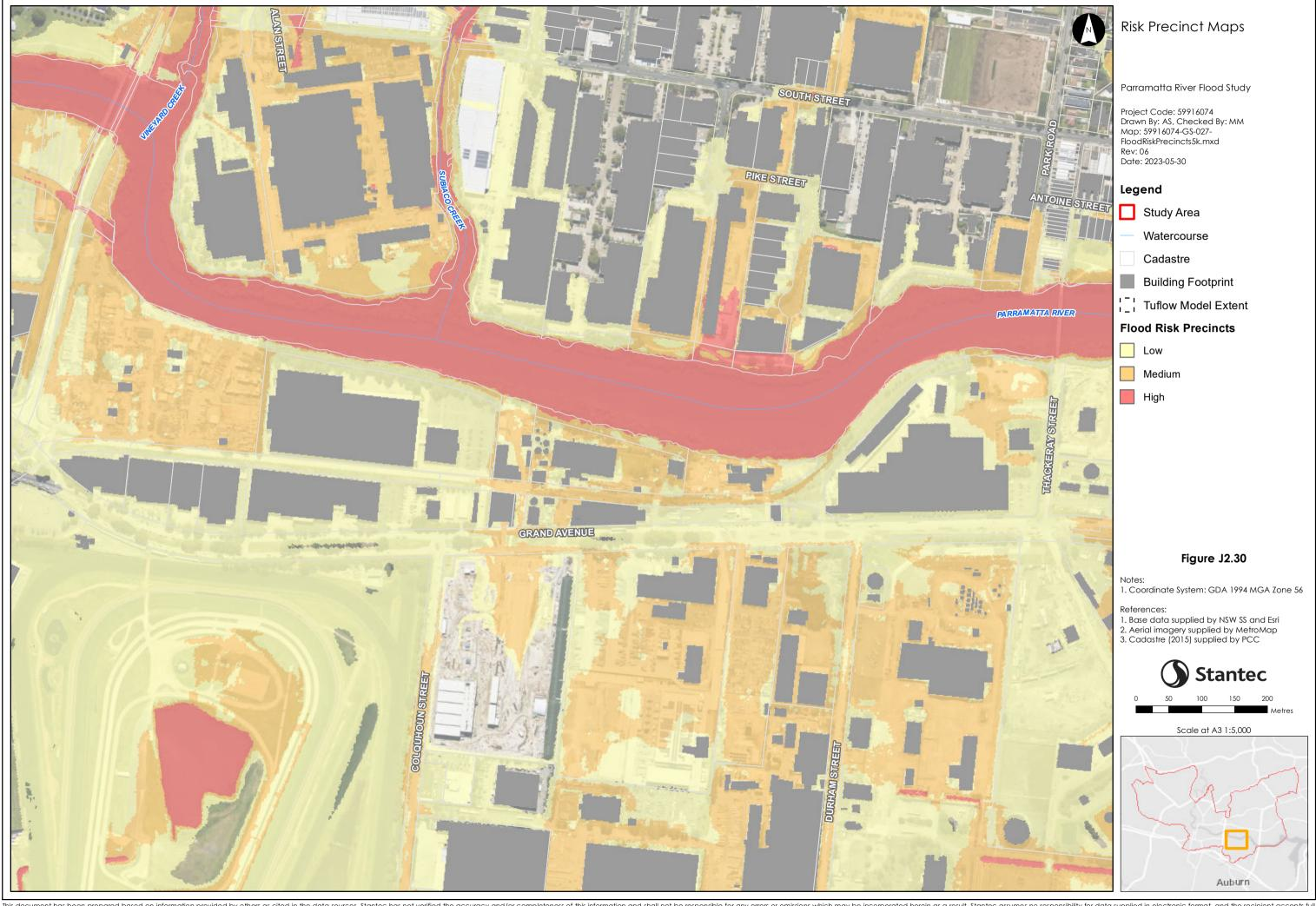
**DRAFT - FOR PUBLIC EXHIBITION** 

esponsibility for verifying the accuracy and completeness of the data

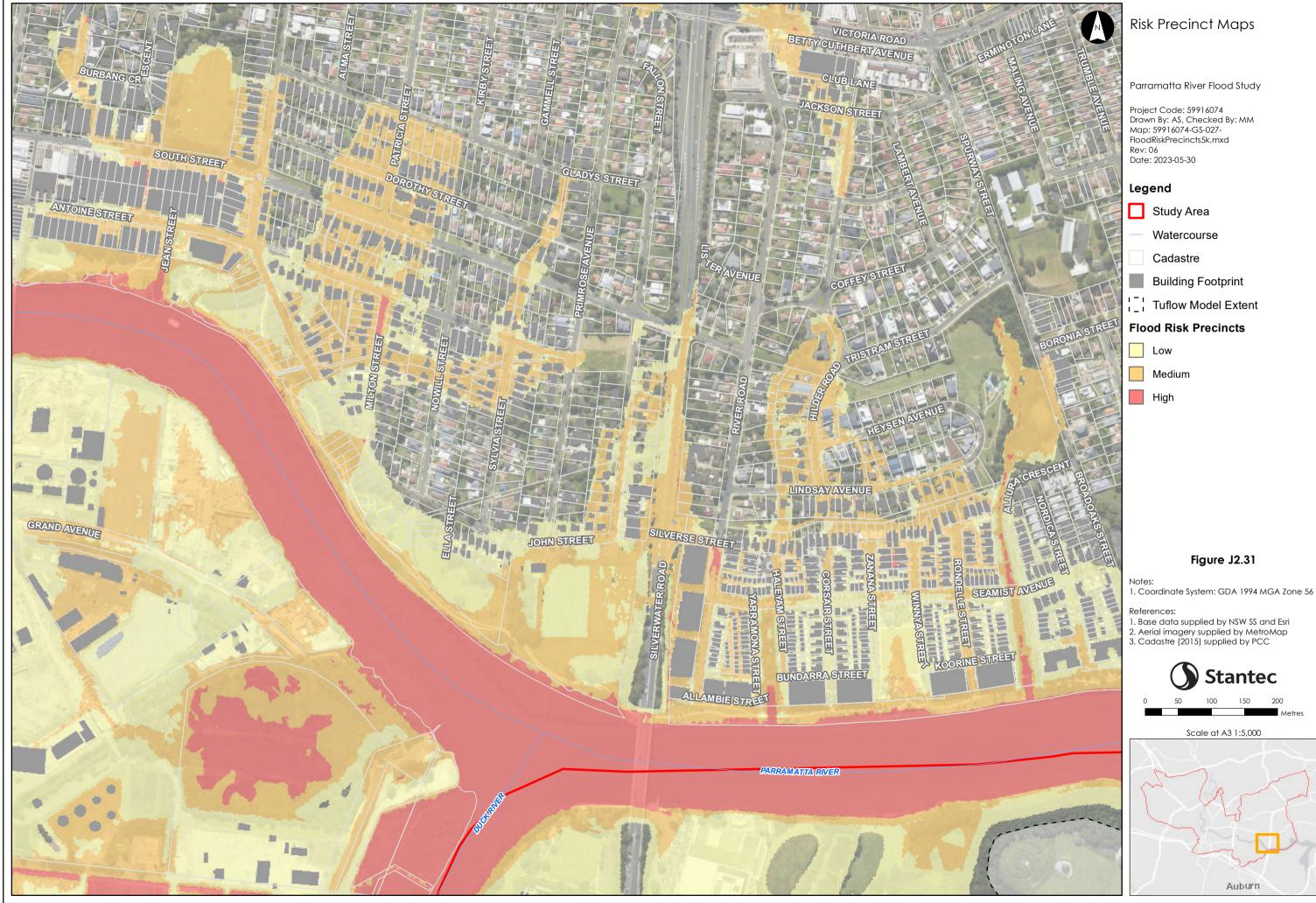


DRAFT - FOR PUBLIC EXHIBITI ON

responsibility for verifying the accuracy and completeness of the date

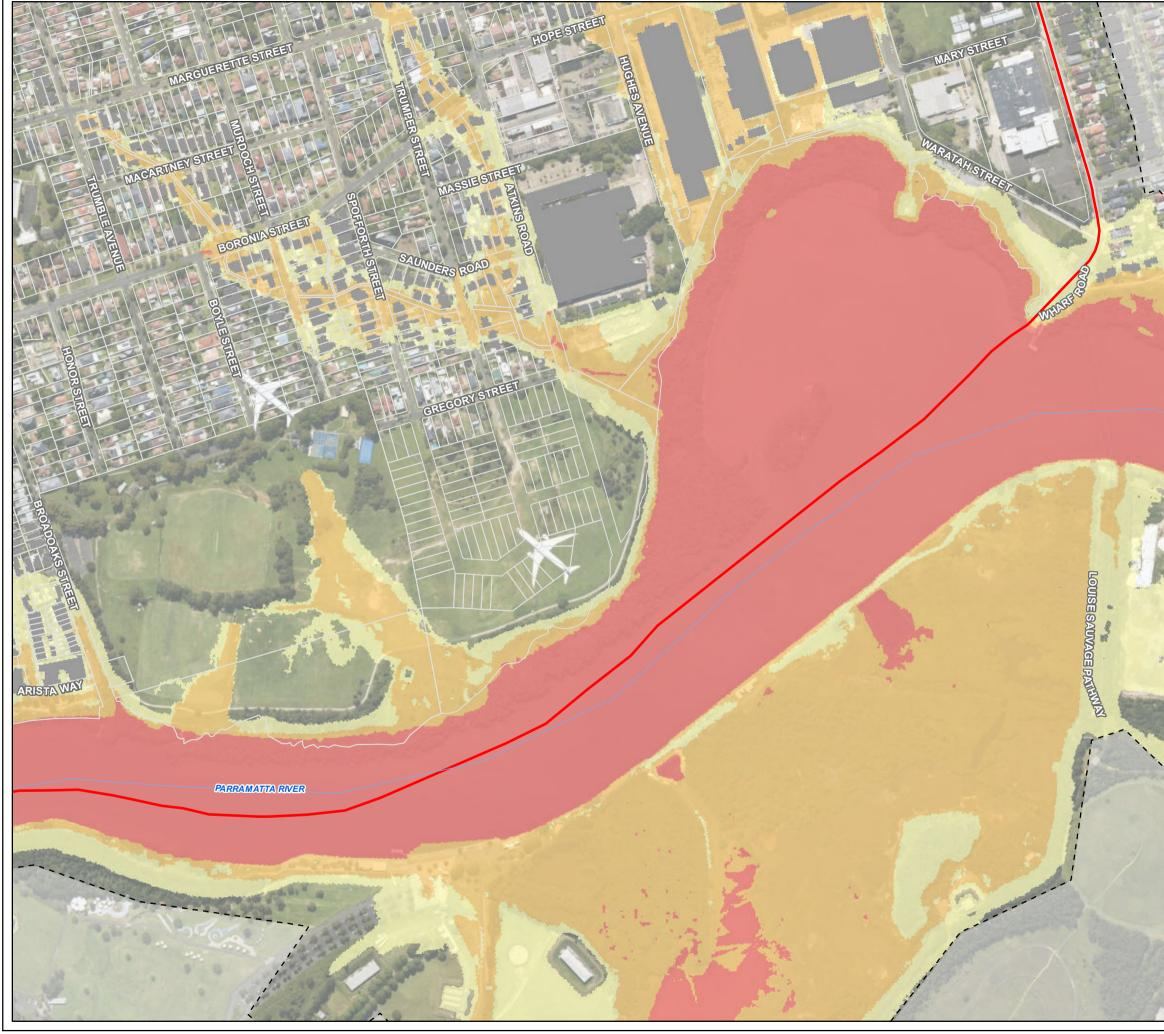


This document has been prepared based on information provided by others as cited in the data sources. Stantec has not verified the accuracy and/or completeness of this information and shall not be responsible for any errors or omissions which may be incorporated herein as a result. Stantec assumes no responsibility for data supplied in electronic format, and the recipient accepts full DRAFT - FOR PUBLIC EXHIBITION



DRAFT - FOR PUBLIC EXHIBITION responsibility for verifying the accuracy and completeness of the data

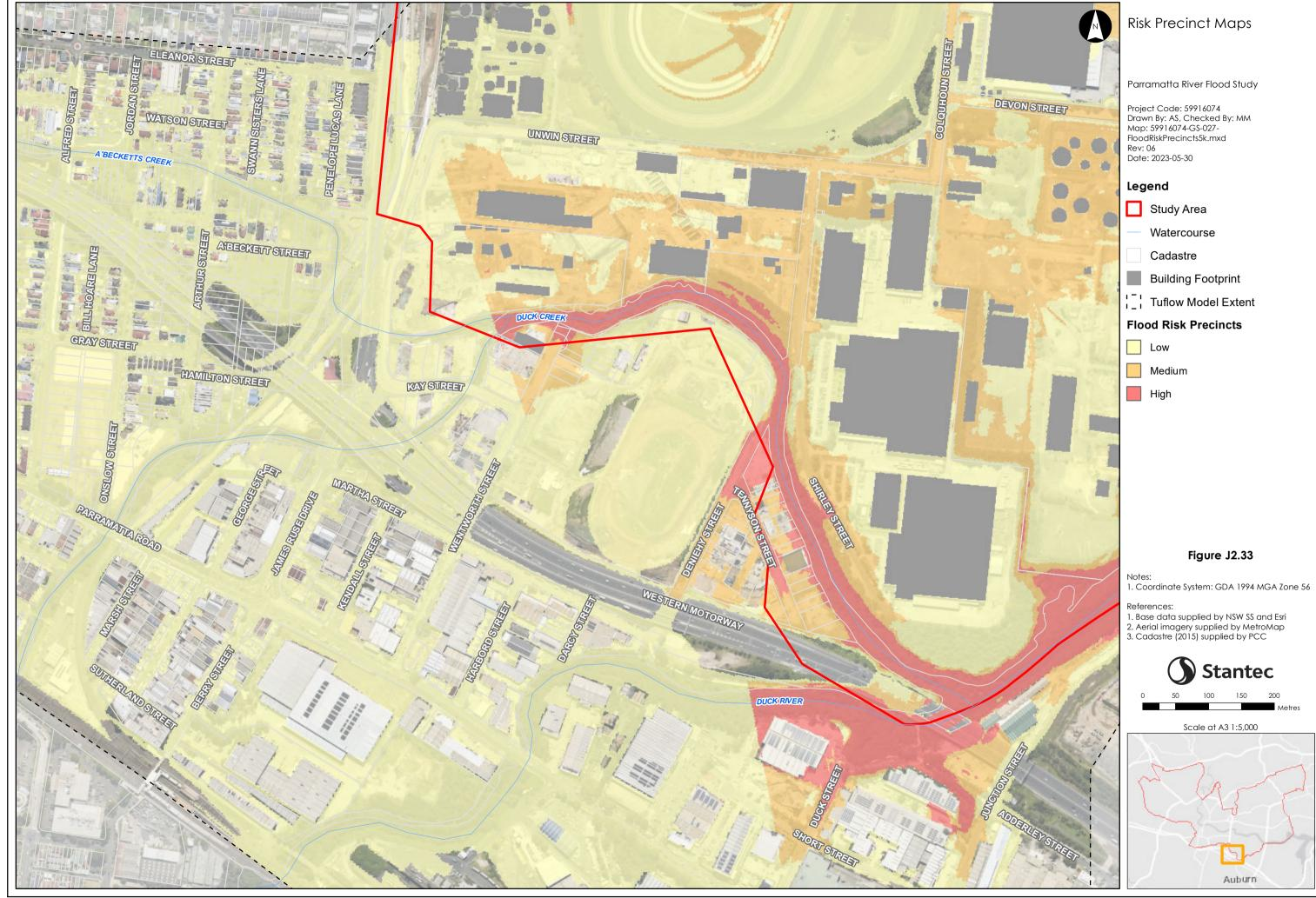
Study Area
------------



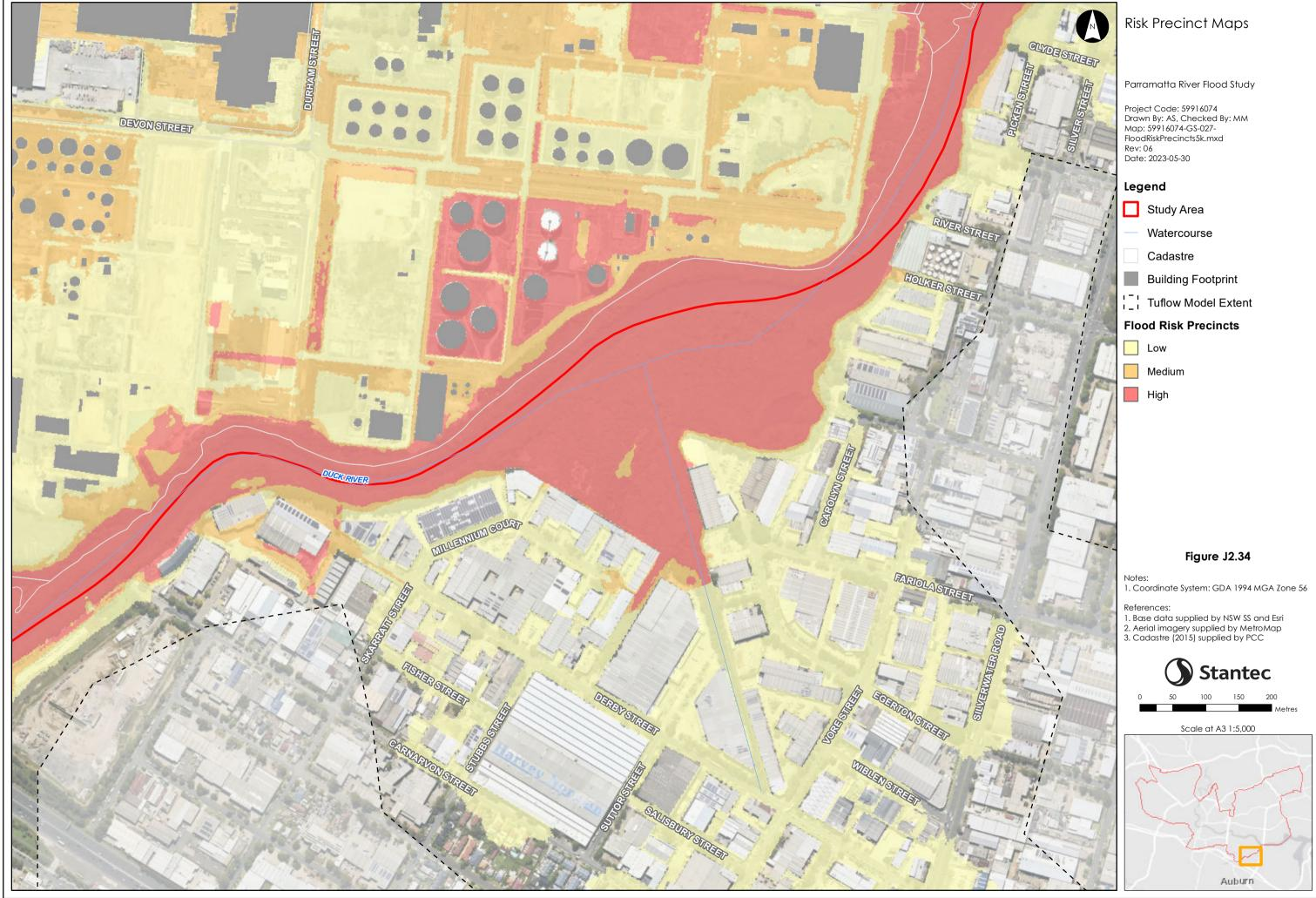
This document has been prepared based on information provided by others as cited in the data sources. Stantec has not verified the accuracy and/or completeness of this information and shall not be responsible for any errors or omissions which may be incorporated herein as a result. Stantec assumes no responsibility for data supplied in electronic format, and the recipient accepts full responsibility for verifying the accuracy and completeness of the data.

# Risk Precinct Maps Parramatta River Flood Study Project Code: 59916074 Drawn By: AS, Checked By: MM Map: 59916074-GS-027-FloodRiskPrecincts5k.mxd Rev: 06 Date: 2023-05-30 Legend Study Area Watercourse Cadastre **Building Footprint** Tuflow Model Extent **Flood Risk Precincts** Low Medium High Figure J2.32 Notes: 1. Coordinate System: GDA 1994 MGA Zone 56 References: Base data supplied by NSW SS and Esri Aerial imagery supplied by MetroMap Cadastre (2015) supplied by PCC **Stantec** 100 1.50 Scale at A3 1:5,000

Auburn



This document has been prepared based on information provided by others as cited in the data sources. Stantec has not verified the accuracy and/or completeness of this information and shall not be responsible for any errors or omissions which may be incorporated herein as a result. Stantec assumes no responsibility for data supplied in electronic format, and the recipient accepts full responsibility for verifying the accuracy and completeness of the data.



This document has been prepared based on information provided by others as cited in the data sources. Stantec has not verified the accuracy and/or completeness of this information and shall not be responsible for any errors or omissions which may be incorporated herein as a result. Stantec assumes no responsibility for data supplied in electronic format, and the recipient accepts full responsibility for verifying the accuracy and completeness of the data.

